BIKE SHARE EXPANSION

111

Cedar Grove Neighborhood Association April 9, 2019



City of Boston Mayor Martin J. Walsh



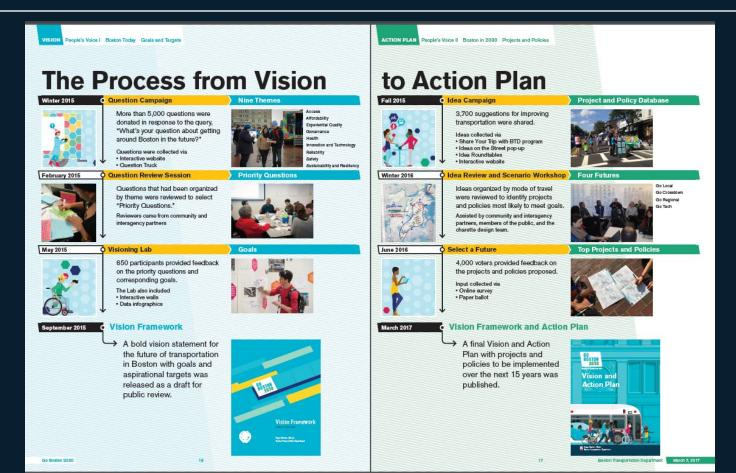
BIKE SHARE TODAY

- 270+ stations
- 2500+ bikes
- Owned by
 - Boston,
 - Brookline,
 - Cambridge, and
 - Somerville
 - And soon Everett!
- 8+ million trips





GO BOSTON 2030: VISION AND ACTION PLAN



GO BOSTON 2030: EARLY ACTION

- 2030 ASPIRATION: Every home in Boston will be within a 10-minute walk of a rail station or key bus route, Hubway station, and car share.
- Early action commitment to increase the number of bike share stations in Boston

VISION People's Voice I Boston Today Goals and Targets

Local **Bikeshare Network** Expansion

Increase the number of bikes and stations to reach more Bostonians

Project Description

tis a newer type of public ion for gritting around the city and adjacent region. Launched in in alms to grow its part of est areas of the system and coader access in all densely-popul

Benefits and Issues Addressed

Educulturing provides area residents, visitors, and workers with additional transportation options and increases connectivity within the existing public consecutation notwork, serving as a key fest mile instanile connection to rapid transit, commuter rail mations, and bue stops. Bikeshare below reduce the number of single-occupant vehicle trips for work and non-work purposes in the region, supporting Borron's mode shift goals. Additionally, the wideserval profibility of low-cost, eachly hirse lesmanyerse erestency or tow-con, please my festyle and reduce greenhouse gas emissions. In the future, bikeduare stations will be integrated into Neighborhood Mobility microlidaba (al-dal) that chosest has story, cambare, blasshass, electric which harging, and improved waylinding across the city.

ACTION PLAN Propiels trained Boston in 2000 Projects and Public

Project Score · Access 1 a Access 2 a Salety 1 O Safety 2 · Reliability · Attordability O Sustainability/Resiliency 1 O Statambility/Resiliency 2 · Generation intified on the ballet on an



Pato cradit: Externe Kraitar/Boston Globa Funding Sources: Title and other sponsorships,

advertising, private foundation and public agency

process, developer handling, user-generated revenues,

In 2016, 23 new bikeshare stations were installed

Brighton, and the Sugport. Continued expansion is

184

is Rootury, northern Dombaster, East Boston,

Implementation Approximate Cost: \$6.5 million for installation

and CDB capital and operating funds

Who's Responsible: BTD

Time Frame: Ougsing

anticipated.

Public Input

induces should be utilized to work as bot out connections to from buyers that an an arangels, along the Southwest Curridox some range Line stations have Halmest decking stations, but there are fast to no stations in th wight advante surrounders there. Address not taking in these proof would allow particle wh ive farther from transit the opportunity to take to the T

Hiddal you bear Judieray is reponding in resthery and and some the ball of the

2018-19 EXPANSION

- 90+ new stations in Boston
- Largest investment in system, ever
- More reliable, easier to use, available in more neighborhoods





BEING DENSE IS A GOOD THING

- Keep stations near each other
- More nearby stations means more places to find a dock or a bike
- Bike share becomes a more reliable option





EXPANDING THE SYSTEM

- In areas with the most demand for bike share, stations should be no more than a 3- to 5-minute walk
- In neighborhoods that are further from the system's core, stations should be no more than a 10-minute walk






OFF-STREET: SIDEWALKS, PLAZAS



Leave room for people walking, with strollers, in wheelchairs Sidewalk must be at least 11' wide

IN-STREET: PARKING LANES




Provide parking for 19 bikes in the same space as about 3 cars Stored December – April for snow plowing

PRIVATE PROPERTY



Land-owners must agree and sign legal documents Publicly available at all times, easy for crews to service

OTHER AGENCIES AND DEPARTMENTS



MBTA, DCR, Boston Parks, etc. Agencies/departments must agree and sign legal documents



VISIBLE

Sunny Clear of utilities Open for business



Help people feel safe using the bike share station Good night-time lighting, near destinations, visible from the street



Visible **SUNNY** Clear of utilities Open for business



BTD


Our system is entirely solar-powered Without enough sun, the stations don't work

Visible Sunny **CLEAR OF UTILITIES** Open for business



Don't block fire hydrants, sewer grates, and manholes Workers need quick access to maintain essential services

Visible Sunny Clear of utilities **OPEN FOR BUSINESS**



Crews regularly move bikes, sweep or shovel area, and perform maintenance Van needs to stop nearby

GREAT LOCATIONS ARE

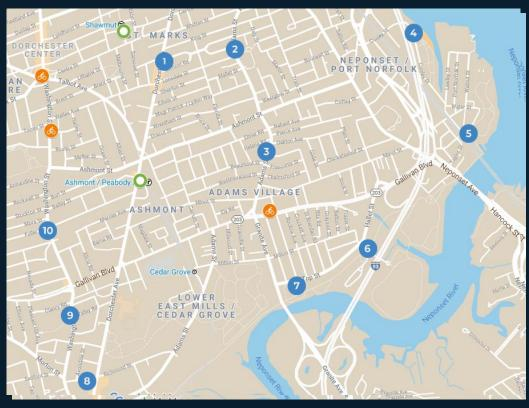
Visible Sunny Clear of utilities Open for business **WHERE YOU WANT TO GO!**





POTENTIAL NEW SITES

5-7 new stations



POTENTIAL SITES


Dorchester Ave at St. Marks Rd Ashmont St at Glenrose Rd 3 Souther Rd at Ashmont St Conley St at Neponset Trail 4 Neponset Trail St at Neponset Trail 5 Hallet St at Neponset Trail 6 Hilltop St at Neponset Trail Lower Mills (three locations) 8 Washington St at Valley Rd Fuller St at Washington St 10

🙆 Existing stations

Coming soon, pending MBTA permits

🕚 2019 potential sites


3. SOUTHER RD AT ASHMONT ST



4. CONLEY ST AT NEPONSET TRAIL




5. NEPONSET TRAIL ST AT NEPONSET TRAIL



6. HALLET ST AT NEPONSET TRAIL



7. HILLTOP ST AT NEPONSET TRAIL




IDEAS? QUESTIONS? COMMENTS?

boston.gov/bike-share-expansion


bikeshare@boston.gov



8. LOWER MILLS A



8. LOWER MILLS B



8. LOWER MILLS C

