16-18 & 22 GARDNER ST.

TABLE OF CONTENTS

| I | Maps & Plot Plan | p. 03 |
|-----|--------------------------------------|-------|
| II | Photographs | p. 08 |
| III | Plans & Elevations for New Structure | p. 20 |
| IV | Proof of Ownership | p. 29 |

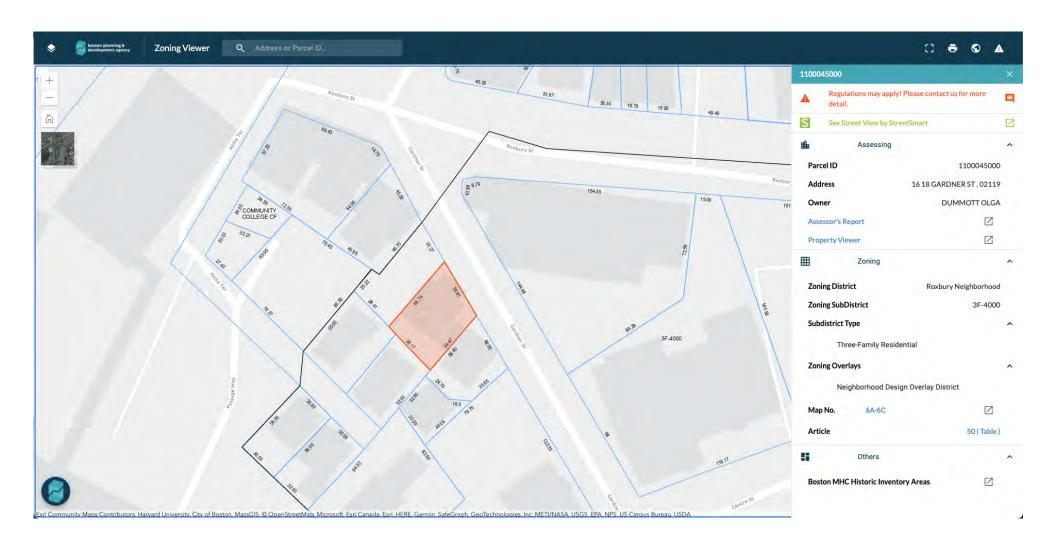
MAPS & PLOT PLAN

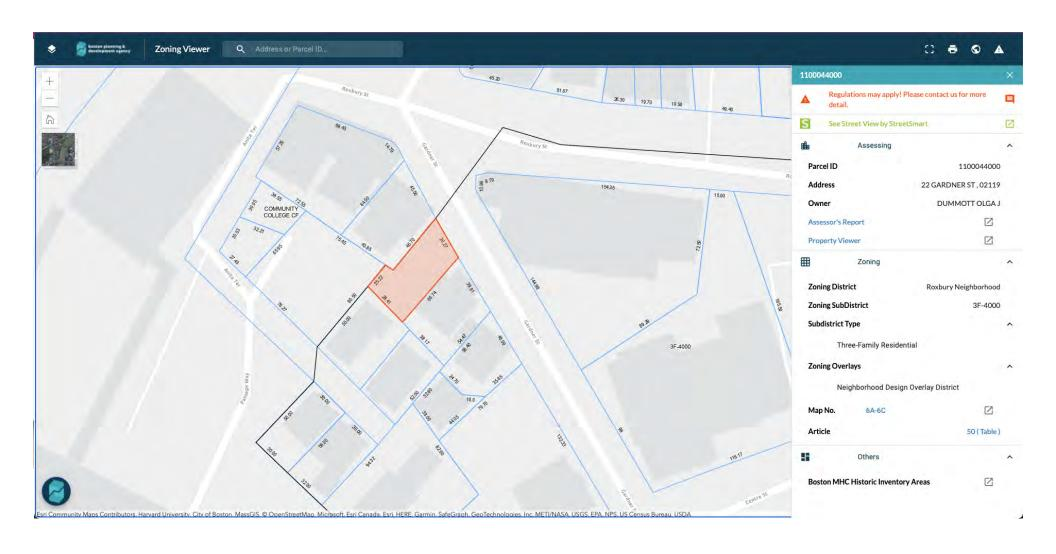


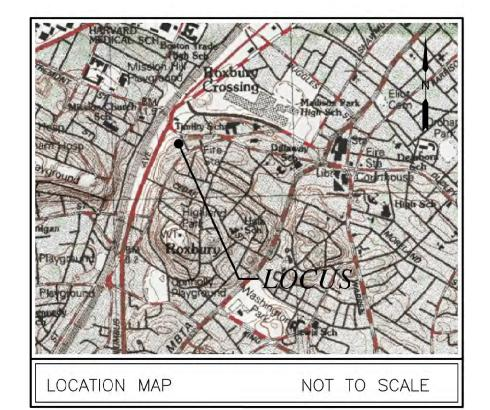
16-22 GARDNER ST LLC Greensmith Development

_

MAP







RECORD OWNER:

PARCEL ID: 1100045000 16-18 GARDNER STREET 16-22 GARDNER LLC 103 TERRACE STREET ROXBURY, MA 02119 LAND COURT CERT No. 137686 LAND COURT PLAN 1303-A

PARCEL ID: 1100044000 22 GARDNER STREET (VACANT) 16-22 GARDNER LLC 103 TERRACE STREET ROXBURY CROSSING, MA 02119 DEED BOOK 65587 PAGE 172

PLAN REFERENCES:

- 1.1. SUFFOLK COUNTY LAND COURT PLAN 1409-A.
- 1.2 SUFFOLK COUNTY PLAN BOOK 5940, PAGE 323.
- 1.3 NORFOLK COUNTY PLAN BOOK 357, PAGE 73. 1.4 NORFOLK COUNTY PLAN BOOK 353, PAGE 133.
- 1.5 FIELD NOTEBOOK 480, PAGE 112.
- 1.6 FIELD NOTEBOOK 586, PAGE 3.
- 2. TOPOGRAPHIC AND DETAIL INFORMATION SHOWN HEREON IS BASED UPON AN ON THE GROUND SURVEY PERFORMED BY MERRILL ENGINEERS AND LAND SURVEYORS BETWEEN MAY AND JULY OF
- 3. ALL ELEVATIONS ARE BASED ON THE BOSTON CITY BASE (B.C.B.)
- SUBJECT SITE IS IN THE "ROXBURY NEIGHBORHOOD" DISTRICT AS DEPICTED ON THE BOSTON PLANNING AND DEVELOPMENT AGENCY ZONING VIEWER.
- 5. EXISTING UTILITIES, WHERE SHOWN, HAVE BEEN COMPILED BASED ON OBSERVED ABOVE GROUND EVIDENCE AND AVAILABLE RECORD PLANS AND ARE TO BE CONSIDERED APPROXIMATE. MERRILL ENGINEERS AND LAND SURVEYORS DOES NOT GUARANTEE THE LOCATION OF THE UNDERGROUND UTILITIES SHOWN OR THAT ALL EXISTING UTILITIES AND/OR SUBSURFACE STRUCTURES ARE SHOWN.

FLOOD NOTE:

COPYRIGHT © BY MERRILL CORPC NO PART OF THIS DOCUMENT MAY BE REPRODING MECHANICAL, PHOTOCOPYING, RECORDING OR OF ANY REGULATIORY AUTHORITY WHICH MAY RE ANY MODIFICATIONS MADE TO THIS DOCUMENT V

BY GRAPHIC PLOTTING ONLY, THIS PROPERTY IS LOCATED IN ZONE X OF THE FLOOD INSURANCE RATE MAP, AS SHOWN ON COMMUNITY MAP No. 25025C0078G, WHICH BEARS AN EFFECTIVE DATE OF SEPTEMBER 25, 2009, AND IS NOT IN A SPECIAL FLOOD HAZARD AREA.

> **ZONING REQUIREMENTS** ROXBURY NEIGHBORHOOD DISTRICT THREE-FAMILY RESIDENTIAL (3F-4000) ZONING SUBDISTRICT MAP NUMBER: 6A/6B NEIGHBORHOOD DESIGN REVIEW OVERLAY DISTRICT

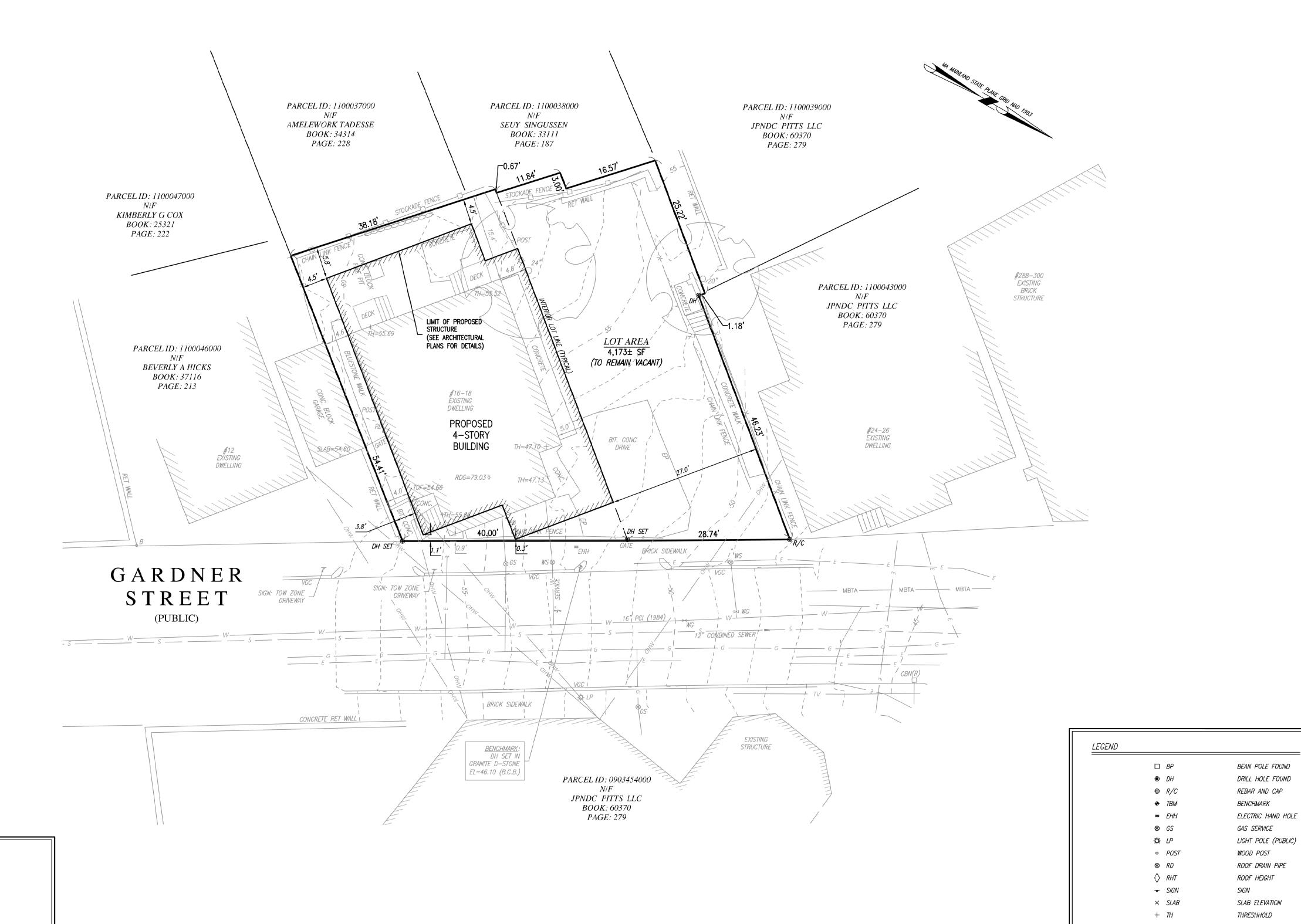
2,000 SF FOR 1 UNIT FRONTAGE/WIDTH 25 FEET BUILDING HEIGHT 35 FEET (3 STORIES) MAX. FLOOR AREA RATIO

MINIMUM YARDS:

20 FEET SIDE 10 FEET* 30 FEET


*SEMI-ATTACHED DWELLINGS, TOWN HOUSE BUILDINGS, AND ROW HOUSE BUILDINGS ARE REQUIRED TO HAVE SIDE YARDS ONLY ON SIDES THAT ARE NOT ATTACHED TO ANOTHER DWELLING.

REFER TO TABLE F - "ROXBURY NEIGHBORHOOD DISTRICT - RESIDENTIAL SUBDISTRICT -DIMENSIONAL REGULATIONS" FOR ADDITIONAL REQUIREMENTS AND/OR RESTRICTIONS THAT MAY APPLY.





REVISIONS



DRAWN BY: DB

DESIGNED BY: ---

CHECKED BY: DLA

CERTIFIED PLOT PLAN #16-22 GARDNER STREET ROXBURY, MASSACHUSETTS

SEPTEMBER 25, 2023


JOB NO. 21-168 LATEST REVISION:


SCALE: 1" = 10'


CERTIFIED PLOT PLAN


SHEET 1 OF

PHOTOGRAPHS

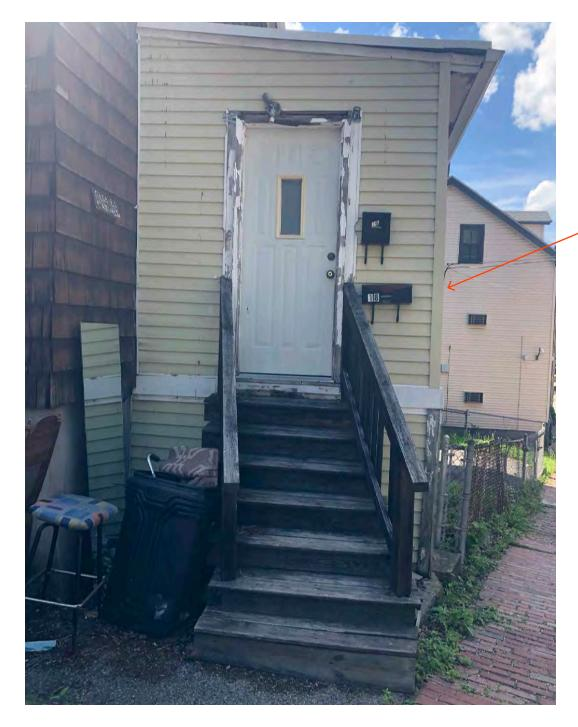














Site: 16 - 18 & 22 Gardner Street



REASONS FOR DEMOLITION

Summary of current building issues:

- Unoccupied and poorly managed property: Broken floor beams and ceilings, etc.
- · Building envelope is mostly rotted, with extensive water and weather damage
- No thermal insulation
- Existing structural members are under-sized for code including floor joists and beams
- · Foundation is extensively rotted, expecially in regards to clay brick portions
- Second Floor is framed with 1x4 studs in many locations, which is non-code compliant and structurally unsound
- Current Ceiling Height is 7' in all rooms. Minimum code is 7' 6". It is not physically possible to raise the ceiling within the existing structure envelope.
- Current interior stairs are 8" rise over 9" run and exceed maximum rise/run building code requirements. Given the
 location of the stairs, making the stairs code compliant will require an entire change of the interior layouts, which in turn make
 two of the bedrooms not code compliant with minimum room width requirements.

The building has limited historical significance paired with severe and unrepairable building deficiencies. The building has not been used for several years that resulted in further deterioration of the interior space. The anticipated renovation expense is financially unfeasible to rectify these issues, thus making it not a viable option to preserve the existing building.







Exterior

The building's exterior conditions exhibit failing materials. The wood deck, soffits, and trims are damaged, and the masonry shows signs of water leakage.









16-22 GARDNER ST LLC Greensmith Development














16-22 GARDNER ST LLC Greensmith Development

















Boston Inspectional Services Department Building and Structures Division

1010 Massachusetts Avenue Boston, MA 02118 Telephone: (617) 635-5300

VIOLATION NOTICE

Marc A. Joseph Inspector of Buildings

16-22 GARDNER LLC & AUTHORIZED AGENT 48 LAMBERT AVE, #3 ROXBURY, MA 02119

DATE FILED: 12/12/2023

INSPECTOR:

Ciaran McDevitt

VIOLATION NUMBER: V720117

Owner or in control of property located in the City of Boston at:

16 - 18 GARDNER ST ROXBURY, MA 02119

WARD: 11

The Commissioner of the City of Boston Inspectional Services Department and the Inspector of Buildings of the City of Boston have adjudged certain property owned or controlled by you to be in violation of the Massachusetts State Building Code, pursuant to M.G.L. c. 143 s. 1 et seq., and 780 CMR 114.0 et seq. (9th Ed.), as amended. Notice of said violation and order to abate same through the remedy and within the time prescribed below is hereby provided pursuant to 780 CMR 114.2.

| 780 C | MR: Description | Violation Remedy |
|-------|--|---|
| 116 | Unsafe Structures | To remedy this condition: |
| | Building is structurally compromised and is in danger of collapsing. | Secure services of structural engineer for report and recommendation for safe ways raze or repair building. Apply and secure permit for same. |

Failure to correct this Violation within 24 Hours of service of this Notice will result in criminal prosecution and/or civil penalties and fines.

Inspector Ciaran McDevitt Phone: (617)961-3388

Email: ciaran.mcdevitt@boston.gov

Date Issued

For the Commissioner


Structural Investigation Report

Property Address: 16-18 Gardner St, Boston, MA 02119

> Prepared For: **Evan Smith**



Prepared by SurfZone Engineering Consultants LLC August 21, 2023



INTRODUCTION

The subject structure was visited on August 16, 2023. The subject structure is a multi-family residence built in 1870s.

PURPOSE, LIMITATIONS, AND SCOPE OF INVESTIGATION

- 1. This inspection was to assess the overall structural integrity of the house.
- 2. The scope of this inspection included visual observation of structural components and highlighting the areas of concern.
- 3. No special testing was performed to determine the quality of the material used in the structure.
- 4. This report only covers the safely accessible and exposed areas related to the scope of our visit as discussed during the walkthrough. While the utmost efforts for a thorough and comprehensive inspection have been made, there would be no warranty or guarantee regarding the inspected structure due to the level of uncertainties. This report has been prepared to the best of our engineering judgment.

FIELD INVESTIGATION FINDINGS AND RECOMMENDATIONS

The building consists of two units with an addition in the front. There are several structural issues observed during the visit as listed below:

1. There is a significant slope (4-6 inches over the 10') on the first-floor living room. The ceiling height is 7' and the has a noticeable slope toward the center of the house.



- 2. The stairs from the unit to the basement are not up-to-code with approximately 5' clearance and are not safe.
- 3. The brick foundation wall on the right side of the building is crumbling and has structural bulged, cracked, and needs to be replaced.





4. Extensive and long-term water and humidity exposure in the basement has caused brick foundation walls to dissolve and deteriorate. Replacement is recommended.



5. The main beam in the basement supporting the first-floor framing system is not properly supported and is not structurally sound. This beam is significantly slanted, cracked, and sits on a temporary screw jack. Screw jacks do not have any footing and are not permanent support. The beam end is cut at one side and floats. This beam needs to be replaced with an engineered beam to be installed on lally columns (on designed footings). The floor joists are 3x4 @ 2 spacing, are undersized for the span, and need to be reinforced.



6. The chimney is significantly tilted (approximately 3" over 7 ft) and is compromised. This chimney needs to be rebuilt and is not salvageable/repairable.




7. There are signs of severe boring insect damage on the floor framing on the southwest corner of the house. It is recommended to engage a qualified pest control contractor to inspect and treat as needed. The compromised members need to be completely replaced with designed members.





8. The two main beams supporting the other side of the house (northwest side – furnace room) are not structurally supported. One of the beams is supported by a compromised brick support at the end. This beam and the perimeter sill beam have signs of boring insect damage and need to be replaced. The existing floor framing is not safe to walk and needs temporary shoring before complete construction.











9. The Exterior wall framing exposed on the first and 2nd floor (right side looking from the front) shows a 3x4 stud on the flat. This exterior wall framing appears to be insufficient for insulation. The exterior wall studs on the 2nd floor are smaller (1" thick) and need to be reframed completely for lateral load-bearing strength. The exterior siding has signs of significant boring insects and needs to be completely redone.





- 10. The attic was not safely accessible for inspection at the time of the visit.
- 11. The front addition appears to have not been built in a designed footing and the stairs are not up to code.

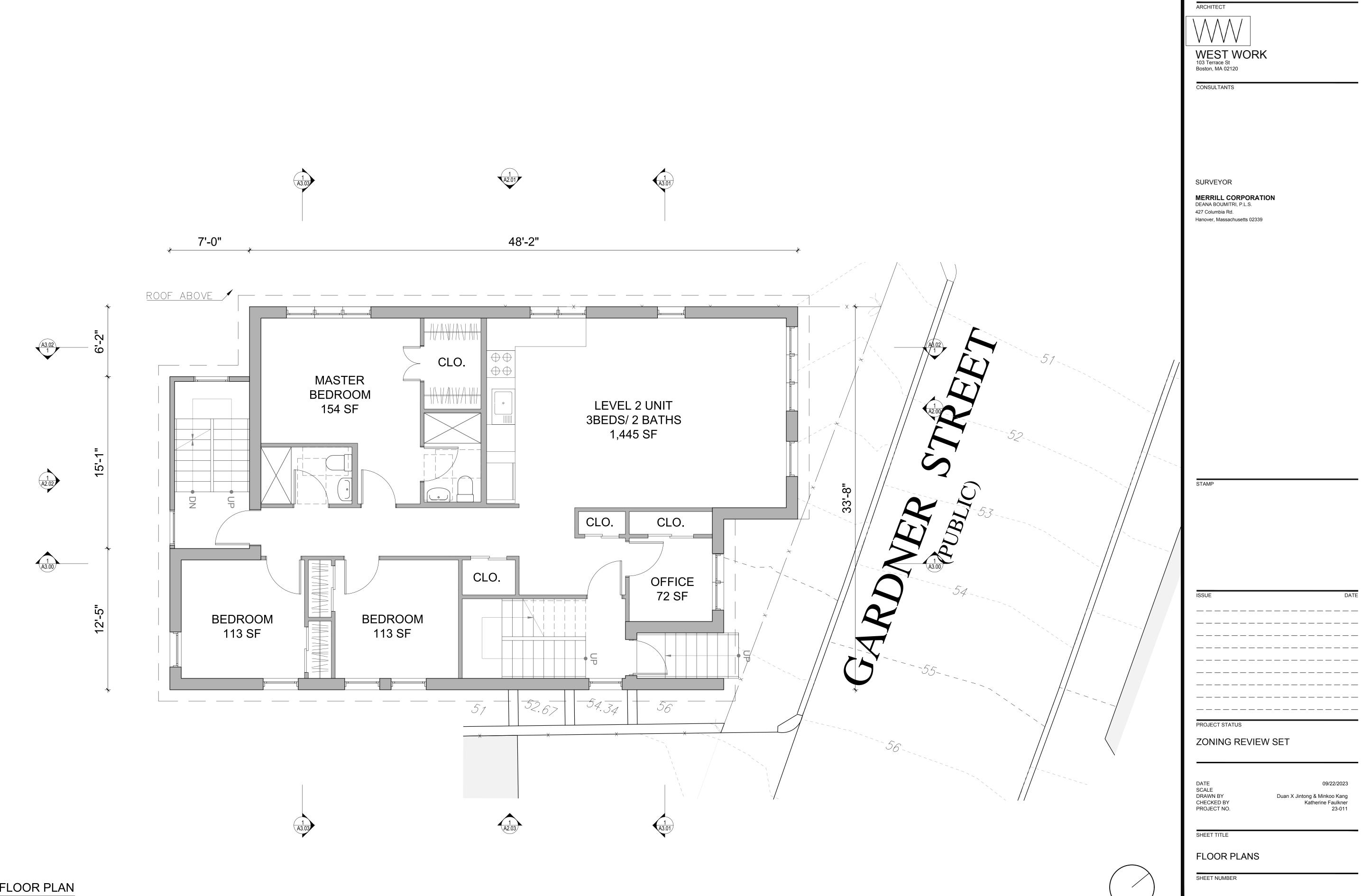


12. This inspection and attached report only cover the safe and accessible areas of concern, which have been discussed during the walkthrough.

PLANS & ELEVATION FOR NEW STRUCTURE



| | | | | _ | | _ | | _ | _ | _ | | _ | | _ | | _ |
|----|-----|----|---|---|---|---|---|---|---|---|---|---|---|---|---|---|
| _ | _ | _ | _ | _ | _ | _ | _ | _ | _ | _ | _ | _ | _ | _ | _ | — |
| _ | _ | _ | _ | _ | _ | _ | _ | _ | _ | _ | _ | _ | _ | _ | _ | _ |
| _ | _ | _ | _ | _ | _ | _ | _ | _ | _ | _ | _ | _ | _ | _ | _ | — |
| _ | _ | _ | _ | _ | _ | _ | _ | _ | _ | _ | _ | _ | _ | _ | _ | — |
| _ | _ | _ | _ | _ | _ | _ | _ | _ | _ | _ | _ | _ | _ | _ | _ | _ |
| _ | _ | _ | _ | _ | _ | _ | _ | _ | _ | _ | _ | _ | _ | _ | _ | _ |
| _ | _ | _ | _ | _ | _ | _ | _ | _ | _ | _ | _ | _ | _ | _ | _ | _ |
| СТ | STA | TH | 9 | | | | | | | | | | | | | _ |



PROJECT NAME / LOCATION

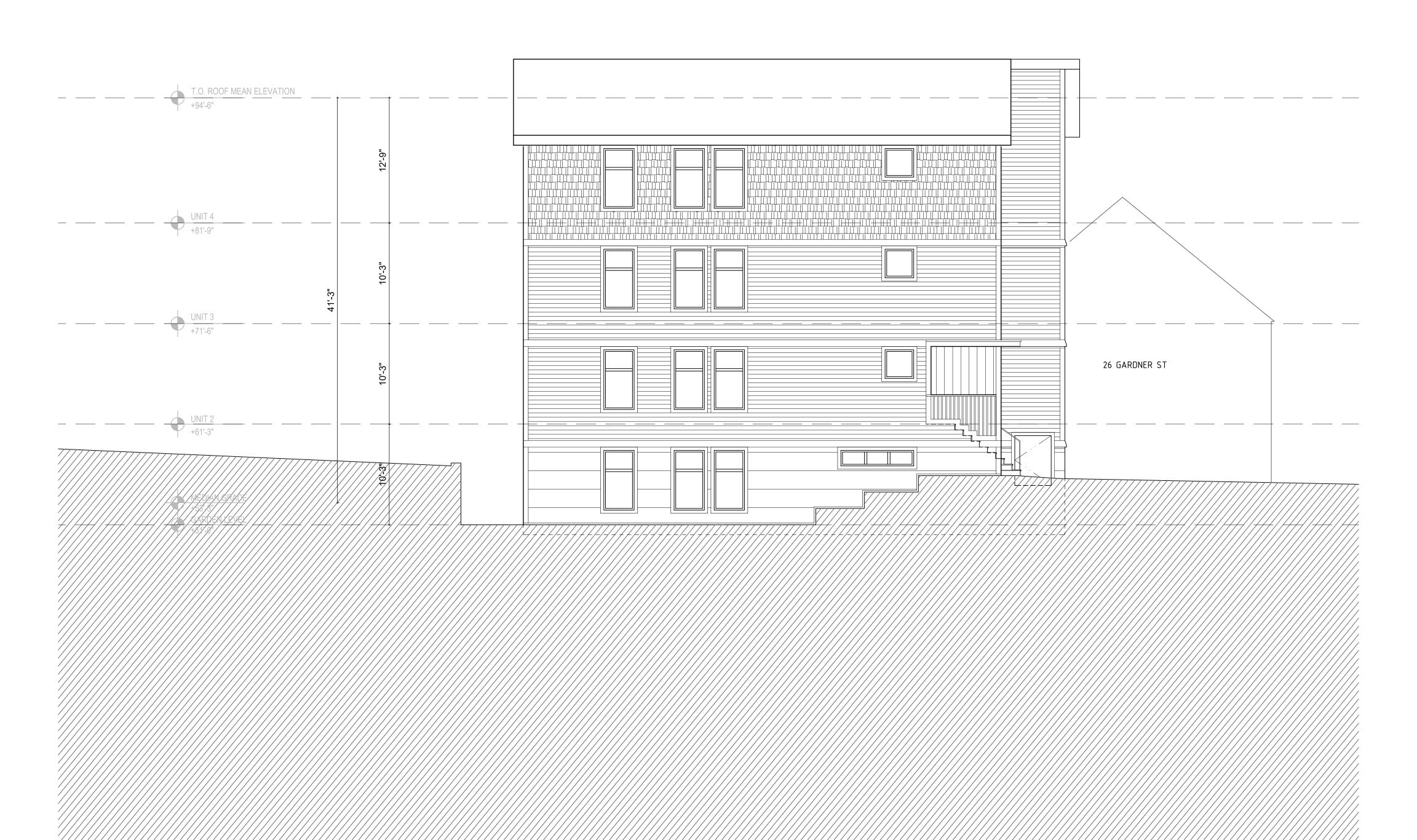
GARDNER STREET
16-22 Gardner Street
Roxbury, MA 02119

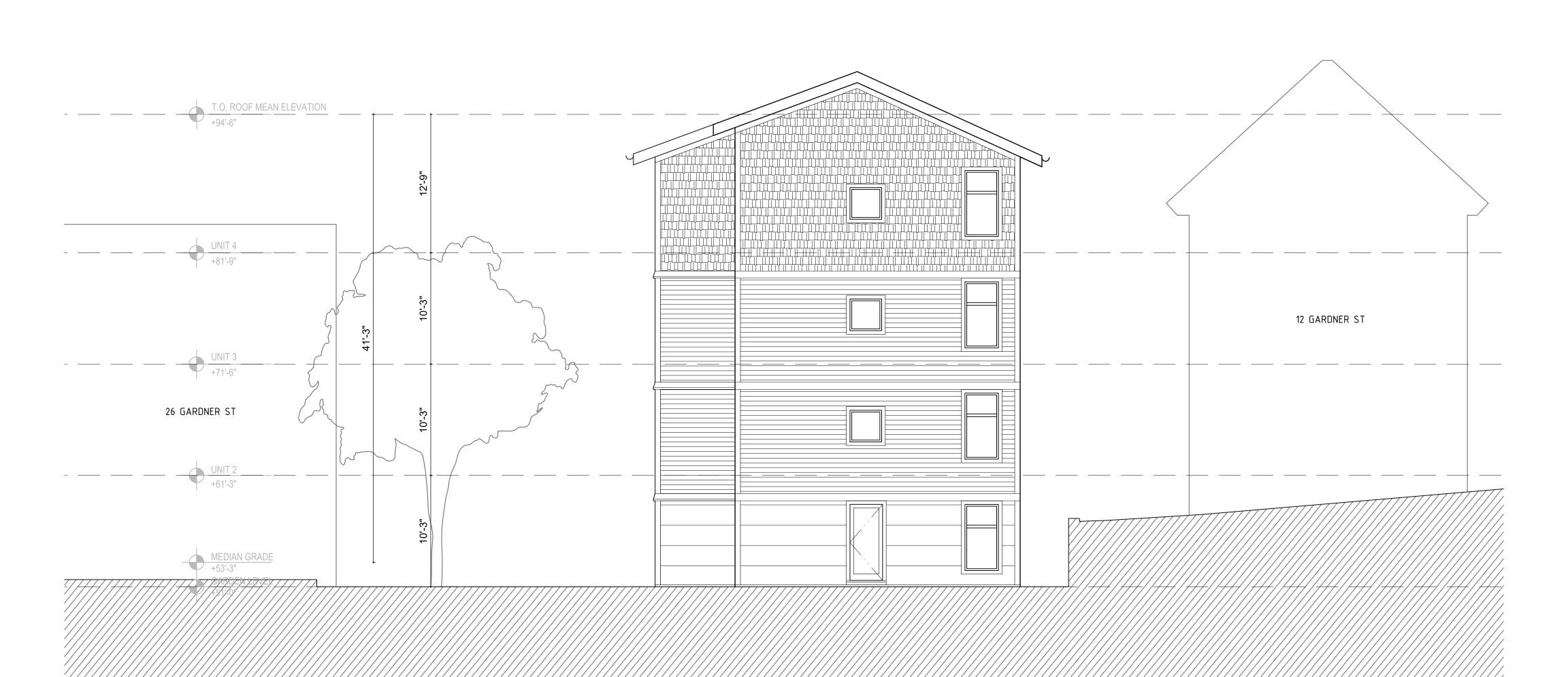
16-22 GARDNER LLC.
103 Terrace Street
Roxbury, MA 02120

A1.02

NORTH-EAST ELEVATION









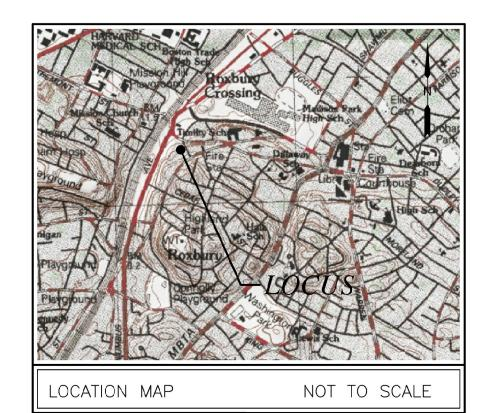
/GARDNER/ST/



ORIGINAL PROPOSAL



OPTION 2: Copy 12 Gardner x2



RECORD OWNER:

PARCEL ID: 1100045000 16-18 GARDNER STREET 16-22 GARDNER LLC 103 TERRACE STREET ROXBURY, MA 02119 LAND COURT CERT No. 137686 LAND COURT PLAN 1303-A

PARCEL ID: 1100044000 22 GARDNER STREET (VACANT) 16-22 GARDNER LLC 103 TERRACE STREET ROXBURY CROSSING, MA 02119

DEED BOOK 65587 PAGE 172

1.4 NORFOLK COUNTY PLAN BOOK 353, PAGE 133.

1.5 FIELD NOTEBOOK 480, PAGE 112.

TOPOGRAPHIC AND DETAIL INFORMATION SHOWN HEREON IS BASED UPON AN ON THE GROUND SURVEY PERFORMED BY MERRILL

DEPICTED ON THE BOSTON PLANNING AND DEVELOPMENT AGENCY ZONING VIEWER.

5. EXISTING UTILITIES, WHERE SHOWN, HAVE BEEN COMPILED BASED ON OBSERVED ABOVE GROUND EVIDENCE AND AVAILABLE RECORD PLANS AND ARE TO BE CONSIDERED APPROXIMATE. MERRILL ENGINEERS AND LAND SURVEYORS DOES NOT GUARANTEE THE LOCATION OF THE UNDERGROUND UTILITIES SHOWN OR THAT ALL EXISTING UTILITIES AND/OR SUBSURFACE STRUCTURES ARE SHOWN.

FLOOD NOTE:

COPYRIGHT © BY MERRILL CORPC NO PART OF THIS DOCUMENT MAY BE REPRODING MECHANICAL, PHOTOCOPYING, RECORDING OR OF ANY REGULATIORY AUTHORITY WHICH MAY RE ANY MODIFICATIONS MADE TO THIS DOCUMENT V

BY GRAPHIC PLOTTING ONLY, THIS PROPERTY IS LOCATED IN ZONE X OF THE FLOOD INSURANCE RATE MAP, AS SHOWN ON COMMUNITY MAP No. 25025C0078G, WHICH BEARS AN EFFECTIVE DATE OF SEPTEMBER 25, 2009, AND IS NOT IN A SPECIAL FLOOD HAZARD AREA.

ZONING REQUIREMENTS ROXBURY NEIGHBORHOOD DISTRICT THREE-FAMILY RESIDENTIAL (3F-4000) ZONING SUBDISTRICT MAP NUMBER: 6A/6B NEIGHBORHOOD DESIGN REVIEW OVERLAY DISTRICT

2,000 SF FOR 1 UNIT 25 FEET FRONTAGE/WIDTH BUILDING HEIGHT 35 FEET (3 STORIES) MAX. FLOOR AREA RATIO

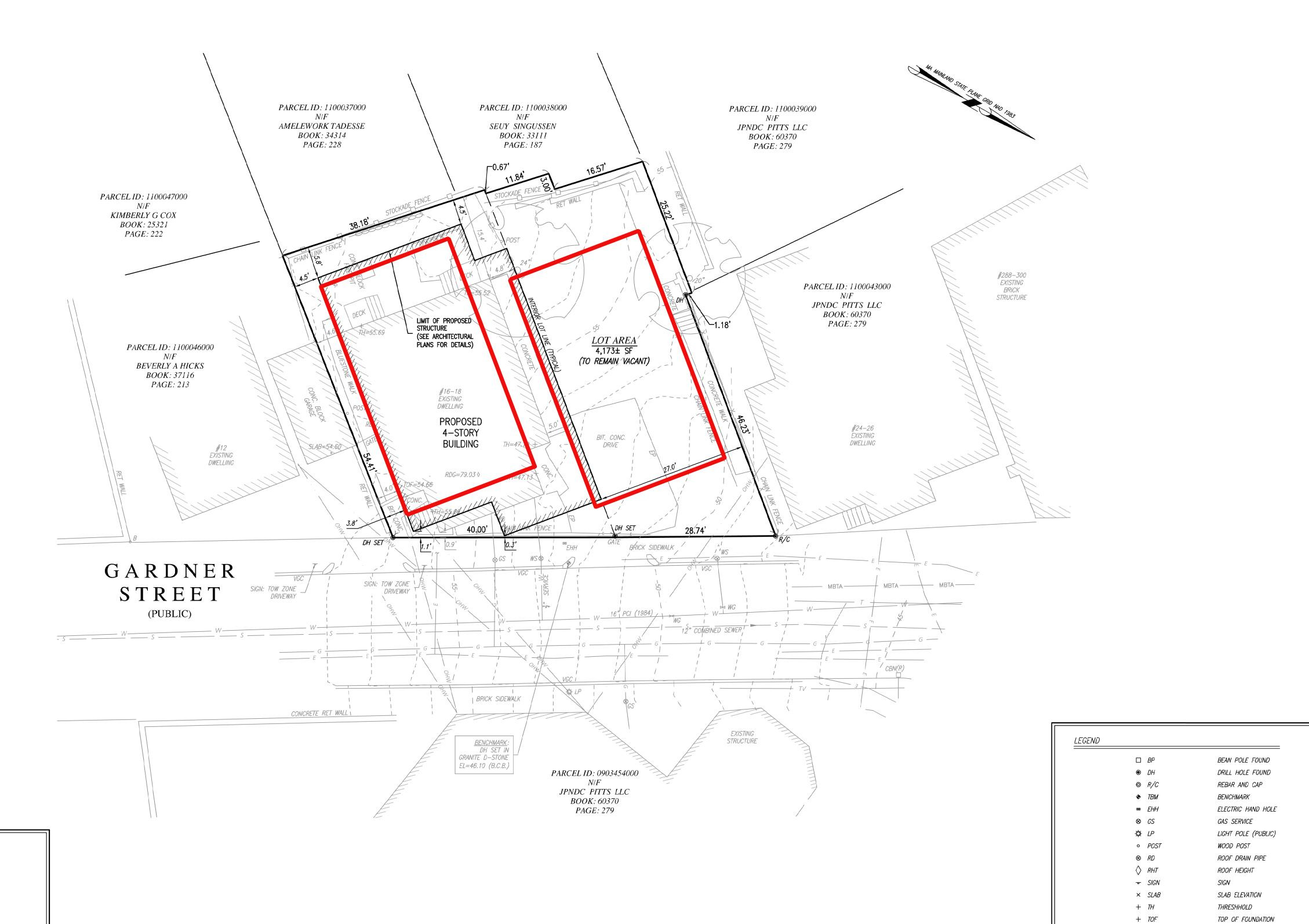
MINIMUM YARDS:

20 FEET SIDE 10 FEET* 30 FEET

*SEMI-ATTACHED DWELLINGS, TOWN HOUSE BUILDINGS, AND ROW HOUSE BUILDINGS ARE REQUIRED TO HAVE SIDE YARDS ONLY ON SIDES THAT ARE NOT ATTACHED TO ANOTHER DWELLING.


REFER TO TABLE F - "ROXBURY NEIGHBORHOOD DISTRICT - RESIDENTIAL SUBDISTRICT -DIMENSIONAL REGULATIONS" FOR ADDITIONAL REQUIREMENTS AND/OR RESTRICTIONS THAT MAY APPLY.

OPTION 2: COPY 12 GARDNER x2



SCALE IN FEET

REVISIONS



DRAWN BY: DB

DESIGNED BY: ---

CHECKED BY: DLA



#16-22 GARDNER STREET ROXBURY, MASSACHUSETTS

SEPTEMBER 25, 2023

SCALE: 1" = 10'

CERTIFIED

DECIDUOUS TREE

WATER SERVICE

WATER GATE

⊗ WS

STOCKADE FENCE

FIELD STONEWALL

---- CONTOUR LINE


JOB NO. 21-168 LATEST REVISION:

CERTIFIED PLOT PLAN

SHEET 1 OF



OPTION 3: Copy 24 Gardner



RECORD OWNER:

PARCEL ID: 1100045000 16-18 GARDNER STREET 16-22 GARDNER LLC 103 TERRACE STREET ROXBURY, MA 02119 LAND COURT CERT No. 137686 LAND COURT PLAN 1303-A

PARCEL ID: 1100044000 22 GARDNER STREET (VACANT) 16-22 GARDNER LLC 103 TERRACE STREET ROXBURY CROSSING, MA 02119 DEED BOOK 65587 PAGE 172

- 1.4 NORFOLK COUNTY PLAN BOOK 353, PAGE 133.
- 1.5 FIELD NOTEBOOK 480, PAGE 112.
- TOPOGRAPHIC AND DETAIL INFORMATION SHOWN HEREON IS BASED UPON AN ON THE GROUND SURVEY PERFORMED BY MERRILL
- DEPICTED ON THE BOSTON PLANNING AND DEVELOPMENT AGENCY ZONING VIEWER.
- 5. EXISTING UTILITIES, WHERE SHOWN, HAVE BEEN COMPILED BASED ON OBSERVED ABOVE GROUND EVIDENCE AND AVAILABLE RECORD PLANS AND ARE TO BE CONSIDERED APPROXIMATE. MERRILL ENGINEERS AND LAND SURVEYORS DOES NOT GUARANTEE THE LOCATION OF THE UNDERGROUND UTILITIES SHOWN OR THAT ALL EXISTING UTILITIES AND/OR SUBSURFACE STRUCTURES ARE SHOWN.

FLOOD NOTE:

COPYRIGHT © BY MERRILL CORPC NO PART OF THIS DOCUMENT MAY BE REPRODING MECHANICAL, PHOTOCOPYING, RECORDING OR OF ANY REGULATIORY AUTHORITY WHICH MAY RE ANY MODIFICATIONS MADE TO THIS DOCUMENT V

BY GRAPHIC PLOTTING ONLY, THIS PROPERTY IS LOCATED IN ZONE X OF THE FLOOD INSURANCE RATE MAP, AS SHOWN ON COMMUNITY MAP No. 25025C0078G, WHICH BEARS AN EFFECTIVE DATE OF SEPTEMBER 25, 2009, AND IS NOT IN A SPECIAL FLOOD HAZARD AREA.

> **ZONING REQUIREMENTS** ROXBURY NEIGHBORHOOD DISTRICT THREE-FAMILY RESIDENTIAL (3F-4000) ZONING SUBDISTRICT MAP NUMBER: 6A/6B NEIGHBORHOOD DESIGN REVIEW OVERLAY DISTRICT

2,000 SF FOR 1 UNIT 25 FEET FRONTAGE/WIDTH BUILDING HEIGHT 35 FEET (3 STORIES) MAX. FLOOR AREA RATIO

MINIMUM YARDS:

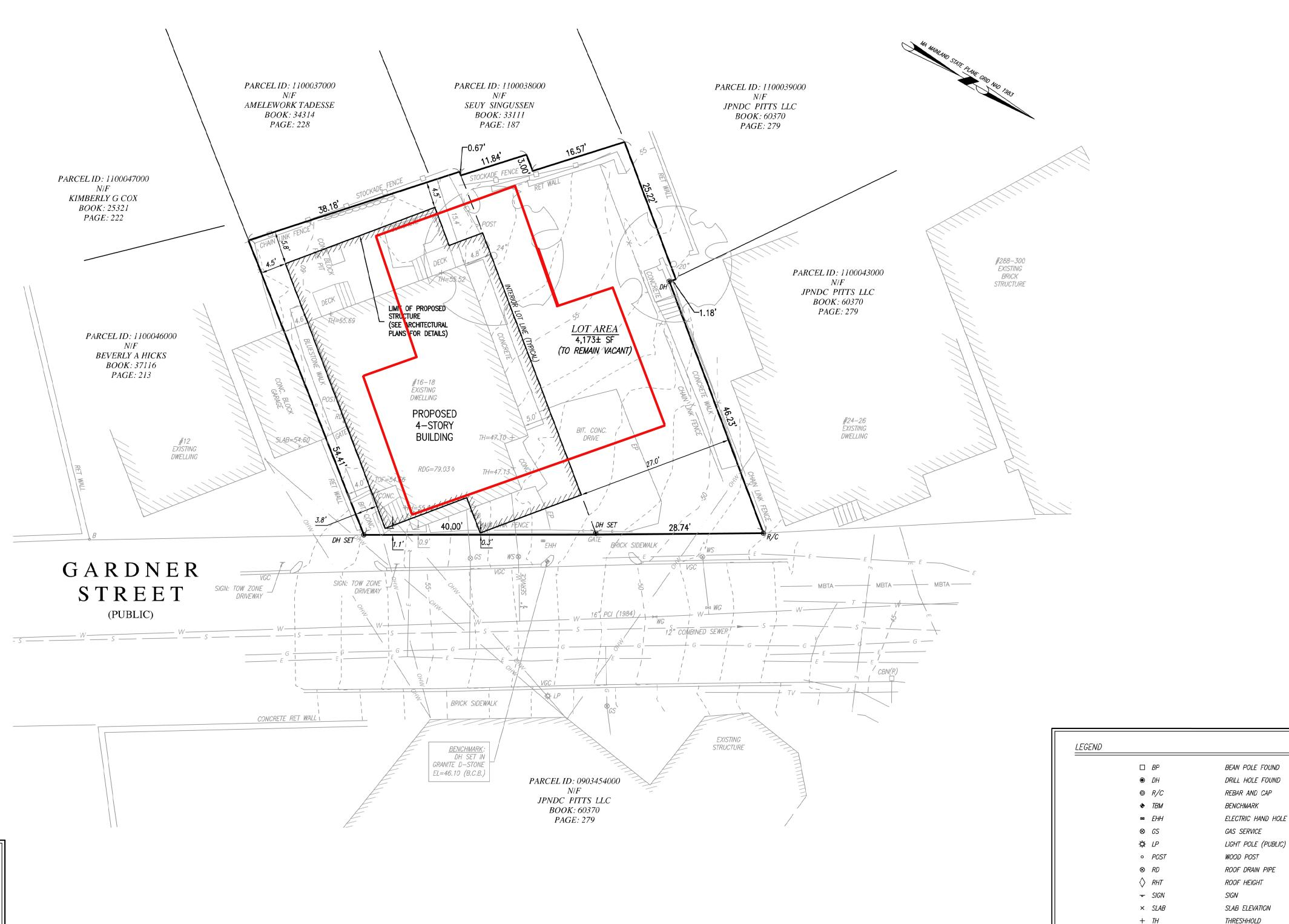
20 FEET SIDE 10 FEET* 30 FEET

*SEMI-ATTACHED DWELLINGS, TOWN HOUSE BUILDINGS, AND ROW HOUSE BUILDINGS ARE REQUIRED TO HAVE SIDE YARDS ONLY ON SIDES THAT ARE NOT ATTACHED TO ANOTHER DWELLING.

REFER TO TABLE F - "ROXBURY NEIGHBORHOOD DISTRICT - RESIDENTIAL SUBDISTRICT -DIMENSIONAL REGULATIONS" FOR ADDITIONAL REQUIREMENTS AND/OR RESTRICTIONS THAT MAY APPLY.


SCALE IN FEET

OPTION 3: COPY 24 GARDNER





REVISIONS



DRAWN BY: DB

DESIGNED BY: ---

CHECKED BY: DLA



CERTIFIED PLOT PLA

#16-22 GARDNER STREET ROXBURY, MASSACHUSETTS

SEPTEMBER 25, 2023

SCALE: 1" = 10'JOB NO. 21-168 LATEST REVISION:

CERTIFIED PLOT PLAN

SHEET 1 OF



52 Lambert Ave

48 Lambert Ave



Image capture: Oct 2023 © 2023 Google

Google Maps 6 Rockledge St





Image capture: Jul 2019 © 2023 Google



Google Maps 13 Lambert St

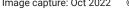


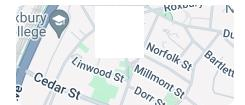




Google Maps 23 Highland Ave







Google Maps 39 Lambert Ave




Image capture: Oct 2023

© 2023 Google




Google Maps 62 Lambert Ave



Image capture: Oct 2023 © 2023 Google



Google Maps 75 Centre St








Google Maps 120 Centre St



Image capture: Oct 2023 © 2023 Google



Google Maps 143 Marcella St







PROOF OF OWNERSHIP

2021 00061037
Bk: 65587 Pg: 172 Page: 1 of 3
Recorded: 08/01/2021 02:58 PM
ATTEST:Stephen J. Murphy, Register
Suffolk County Registry of Deeds

OUITCLAIM DEED

I, **EVALINDA B.D. CASTANEDA**, Personal Representative of the Estate of Olga J. Dummott a/k/a Olga Dummott, pursuant to the power of sale conferred under the probated will, Suffolk Probate and Family Court, Docket No. SU18P1964EA,

for consideration paid and in full consideration of Ten 00/100 (\$10.00) Dollars

grant to **16-22 GARDNER LLC**, A Massachusetts Limited Liability Company with a principal place of business at 103 Terrace Street Roxbury Crossing Massachusetts

with QUITCLAIM COVENANTS

That certain parcel of land commonly known and numbered as 22 Gardner Street, Boston (Roxbury District), Suffolk County, Massachusetts, and more particularly described as follows:

Being the same premises described in an instrument of taking by the Collector/Treasurer of the City of Boston against Felix Selicki dated August 1, 1975 and recorded with the Suffolk Registry of Deeds on August 15, 1975 in Book 8811, Page 249; in a Notice of a Petition to Foreclose against Felix Selicki dated and recorded with said Deeds on May 5, 1981 in Book 9743, Page 39; and in a Final Decree of Foreclosure against Felix Selicki dated March 30, 1990 and recorded with said Deeds on April 30, 1990 in Book 16250, Page 323.

Said premises contains approximately 1,940 square feet of land.

The premises are conveyed subject to the following restrictions and with the benefit and use of the owners (which term shall include its heirs, devisees, administrators, executors, legal representatives, successors and assigns) of that certain property which adjoins the premises located at 18 Gardner Street, Boston (Roxbury District), Suffolk County, Massachusetts:

a.) the Premises are to be used and maintained for open space purposes, including but not limited to, gardening, landscaping and off-street parking;

b.) that no structures are to be erected, constructed or installed upon the premises, whether permanent or temporary in nature except a tool/gardening shed, garage and/or fencing; provided however, notwithstanding any term or provision to the contrary contained herein, the Grantee may construct upon the premises an addition to the existing dwelling unit located at 18 Gardner Street; and

> Lew Office it Monin Abraham 1666 Mari Ars. Sorte 5 Loxington, MA QUIZO

Bk: 65587 Pg: 173

c.) that the premises shall not be used for unsightly storage or other hazardous purpose. The above-described premises are also conveyed subject to and with the benefit of all agreements, easements, appurtenances and restrictions of record insofar as now in force and applicable.

For title see Deed recorded with the Suffolk County Registry of Deeds in Book 18521, Page

22 Gardner Street, Roxbury, MA

Address:

31

CRONNING CONNECTION

Bk: 65587 Pg: 174

Witness my hand and seal this $\mathcal{Z}^{\mathcal{H}}$ day of May, 2021

EVALINDA B.D. CASTANEDA, Personal Representative of the Estate of Olga J. Dummott a/k/a Olga Dummott

COMMONWEALTH OF MASSACHUSETTS

Norfolk, ss.

On this the day of May, 2021, before me, the undersigned notary public, personally appeared EVALINDA B.D. CASTANEDA, Personal Representative of the Estate of Olga J. Dummott a/k/a Olga Dummott, proved to me through satisfactory evidence of identification, which were MADINET (source of ID) to be the person whose name is signed on the preceding or attached document, and acknowledged to me that he signed it voluntarily for its stated purpose

Notary Public

My Commission Expires:

31