



### **PUBLIC MEETING**





## PROJECT TIMELINE

#### **Public Meetings:**

- June 30, 2016
- October 26, 2016
- February 28, 2017
- May 18, 2017
  - Underpass Plan Announced
- November 15, 2017
  - Urban Design
- January 24, 2018
  - Sullivan Square
- March 28, 2018
  - Walking, Biking + Linear Parks
- August, 2018
  - 25% Design Public Hearing

#### **Design Effort:**

Preliminary Design

June 2018

Final Design

July 2020

Advertise Construction

August 2020



# PROJECT GOALS

- Improve pedestrian connections/safety to MBTA Transit Stations and community.
- Decrease traffic congestion.
- Provide bicycle connections.
- Protect Main Street from cut-through traffic.
- Create public/open space.
- Provide opportunities for appropriate development.



# WALKING, BIKING + LINEAR PARKS





**Boston Transportation Department** 











# JANUARY PRESENTATION CONTENTS

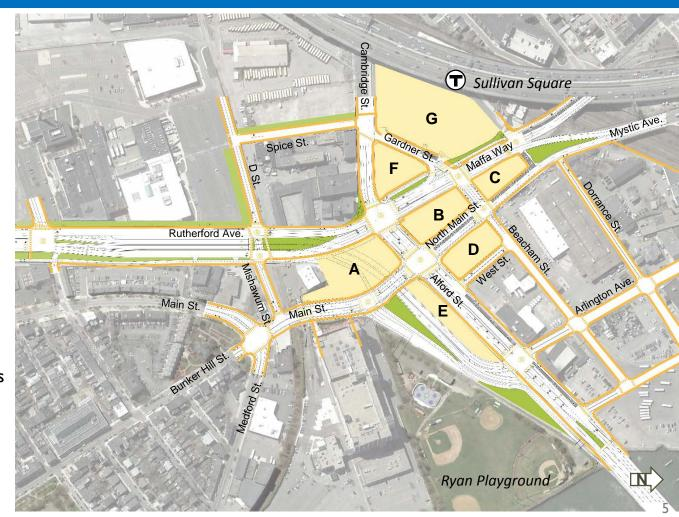
#### **Current Roadway Layout**

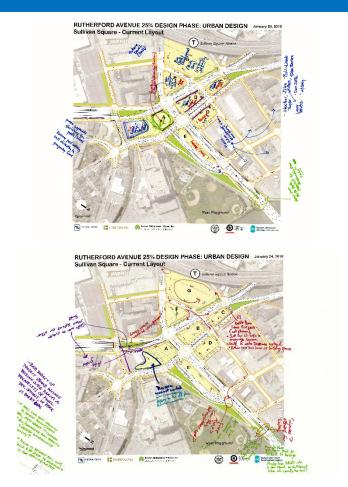
- Future development blocks
- Street tree opportunities
- On-street parking opportunities

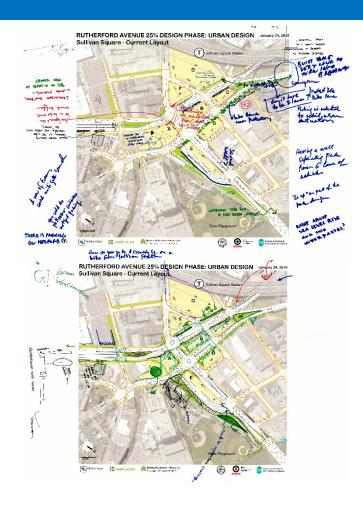
#### **Blocks and Street Alignments**

- Development parcel dimensions
- Civic space design opportunities
- Pedestrian activated frontages
- Sidewalk width studies
- Underground parking considerations
- Residential frontages

#### **Discussion Tables**







JANUARY PRESENTATION FEEDBACK

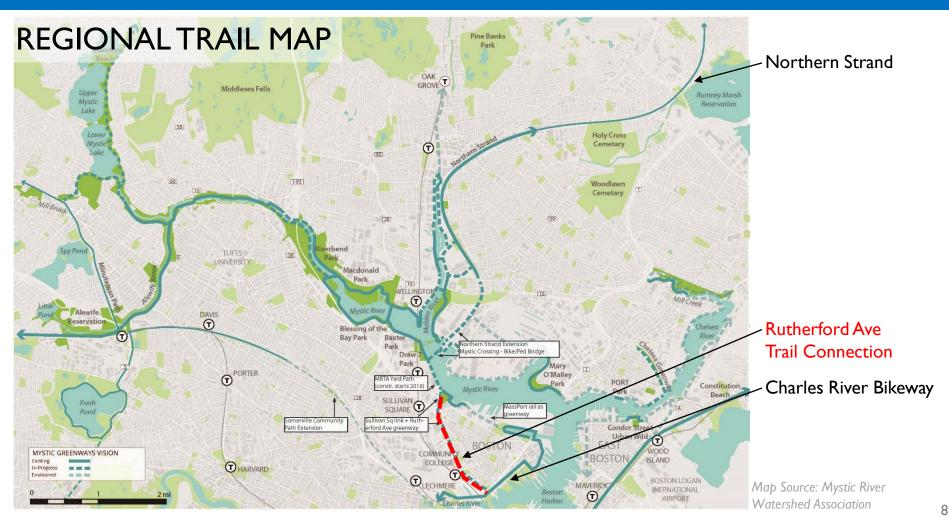




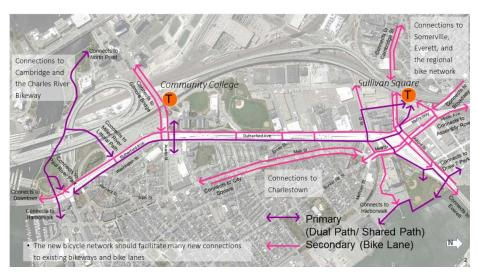


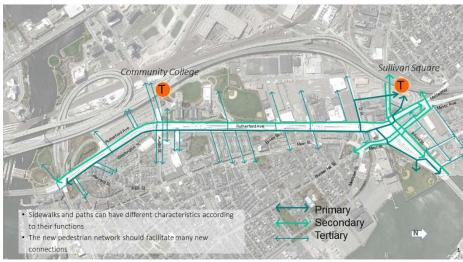
- MIXING ZONES + CROSSINGS
- CONNECTIONS
- OPEN SPACE OPPORTUNITIES
- TREE CANOPY/
  GREEN INFRASTRUCTURE





#### **BICYCLE AND PEDESTRIAN CONNECTIONS**






Bicycles Pedestrians




#### LINEAR PARK AND BOULEVARD

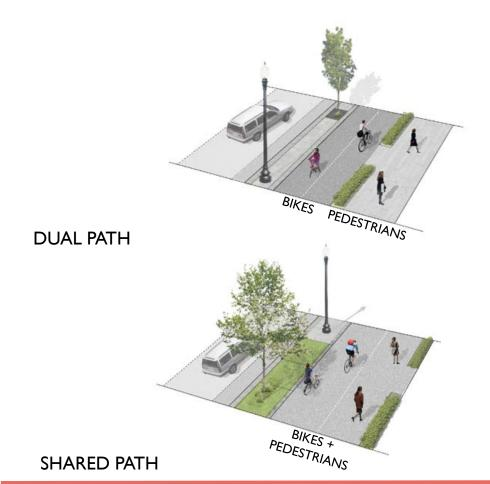




#### LINEAR PARK AND BOULEVARD



#### WHAT IS THE DIFFERENCE BETWEEN DUAL PATH AND SHARED PATH?





DUAL PATH, Western Avenue, Cambridge



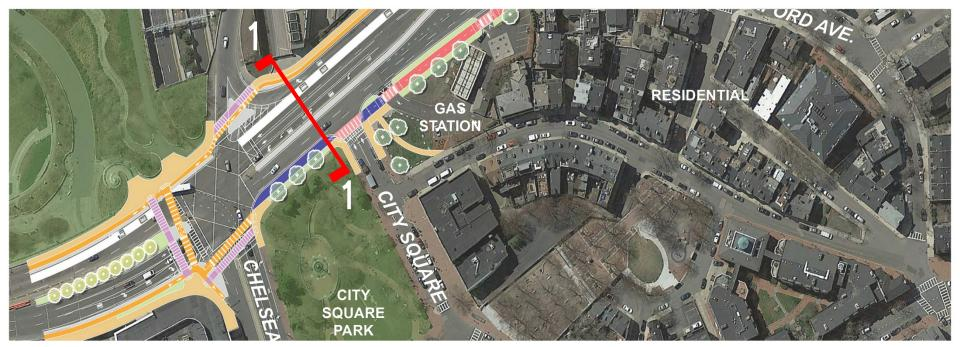
SHARED PATH, Indianapolis Cultural Trail

Source: Indyculturaltrail.org



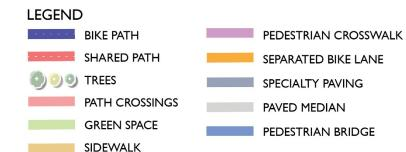
#### I. CITY SQUARE PARK

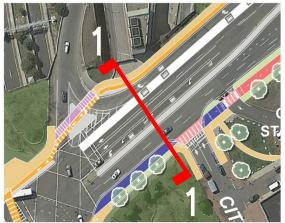




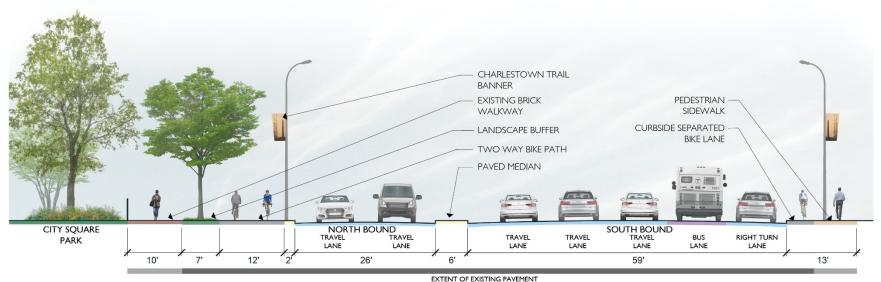
#### I. CITY SQUARE PARK

- Gateway to the Neighborhood and the City
- Connection to Washington Street Bridge
- Existing City Square Park Asset





- 10' wide existing brick sidewalk
- 7' wide treeway
- 12'wide two-way bike path






#### 2. SHARED PATH

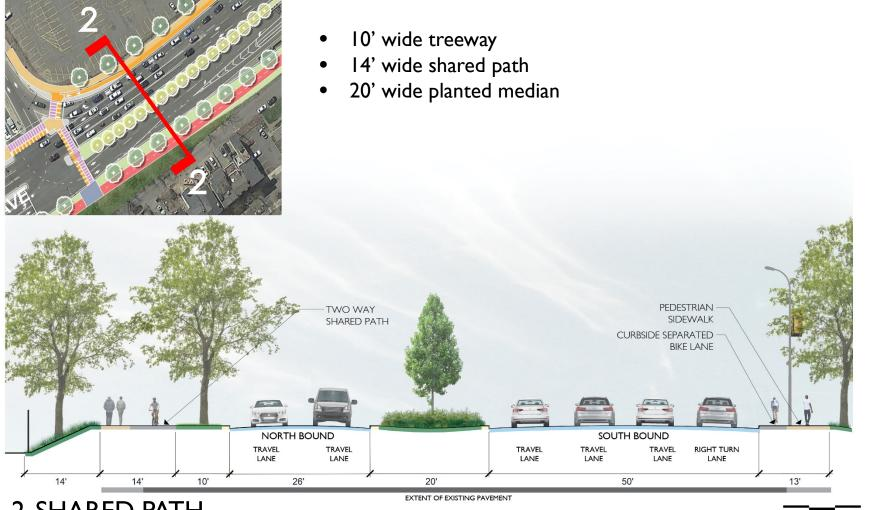




#### 2. SHARED PATH

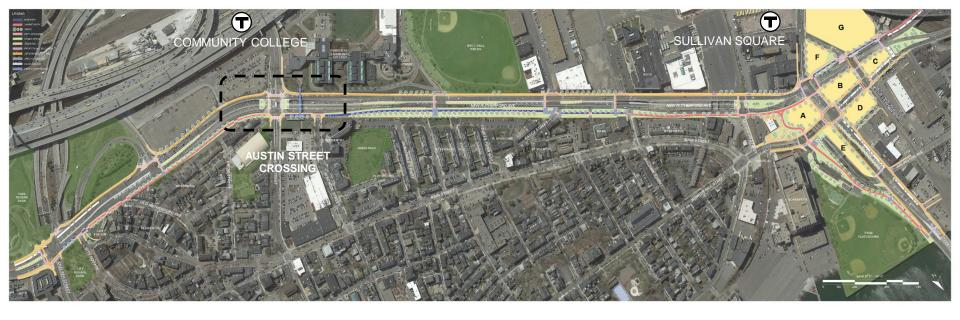
- Narrow existing right of way
- Add wide path + landscaped buffer
- Improve crossings
- Opportunity for additional buffer with future development





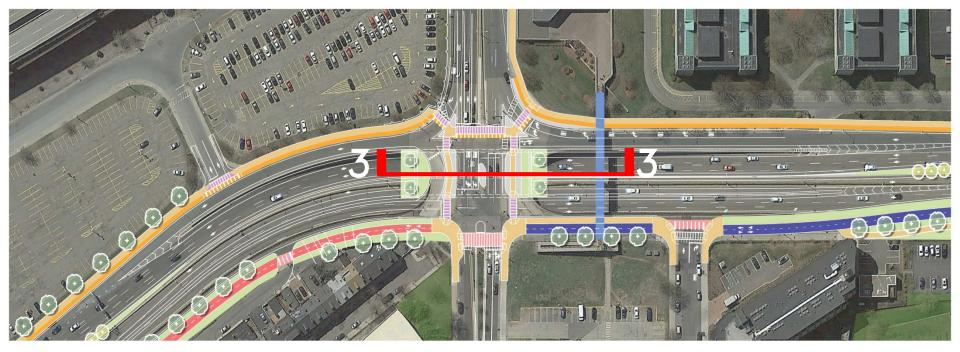
2. SHARED PATH

18




# 3. CROSSING AT AUSTIN STREET + RUTHERFORD AVENUE

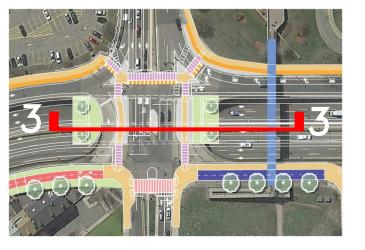




# 3. CROSSING AT AUSTIN STREET + RUTHERFORD AVENUE

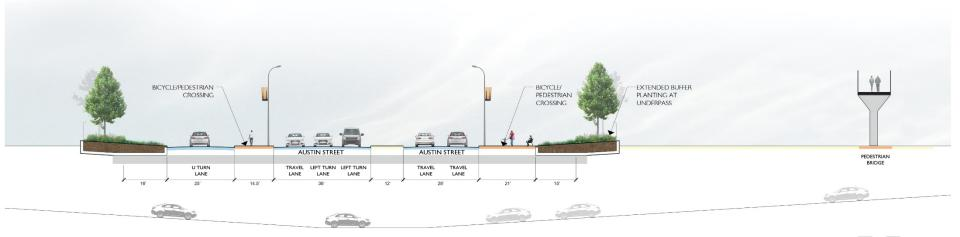
- New wider bridge for pedestrians and cyclists
- Improved crossings of reduced width
- Opportunity to add landscape at crossings







Pedestrian Bridge, Constitution Beach, East Boston



#### 3. CROSSING AT AUSTIN STREET + RUTHERFORD AVENUE




#### 4. DUAL PATH

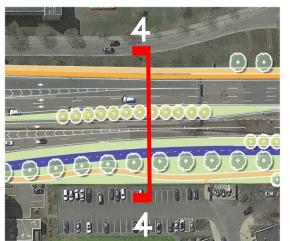


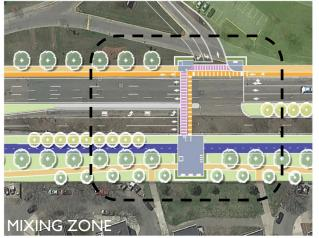


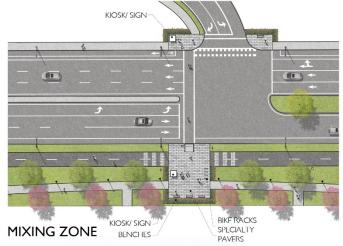
#### 4. DUAL PATH

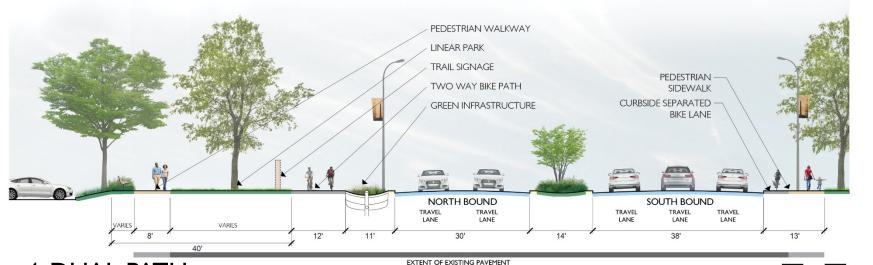
- Wider existing right of way
- Roadway converted to linear park (50' to 60' wide)
- Two way bike path and pedestrian sidewalk
- Opportunities at crossings
- Landscape and planting opportunities
- 8' wide pedestrian walkway
- 12' wide multi-use path











4. DUAL PATH

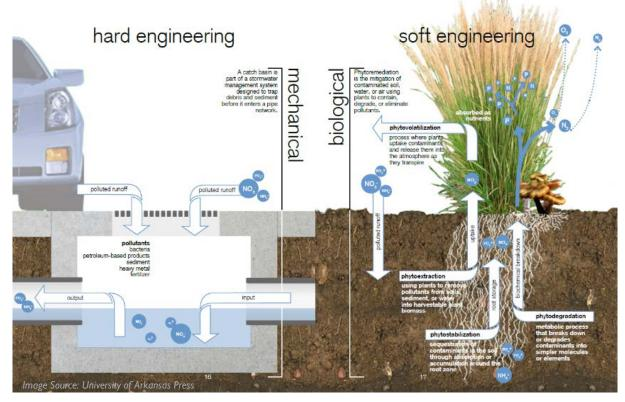
0 5' 10' 15'



PEDESTRIAN + CYCLIST "MIXING ZONE"



DUAL PATH IN LINEAR PARK



- Using landscape to manage stormwater
- Reduce runoff in heavy rain events
- Replenish groundwater

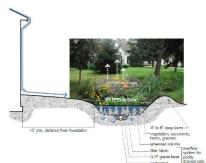
- Reduce pollution
- Add Beauty



# Pervious Paving



#### Rain Garden



#### **GREEN INFRASTRUCTURE**



Dry Swale Adjacent to Ball Field Image Source: Horsley Witten



Pervious Paving
GREEN INFRASTRUCTURE



Stormwater Planters

Image Source: Clark Wilson, USEPA




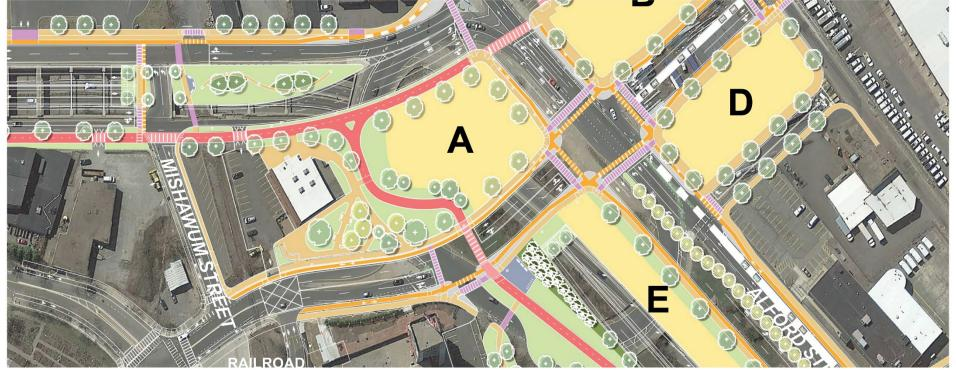
**Green Street** 

Image Source: New York City Green Streets Initiative




#### PARCEL A





#### **PARCEL A**

- Covered underpass
- Gateway space like City Square
- Civic open space + development opportunity
- Shared path splits to East, North + West




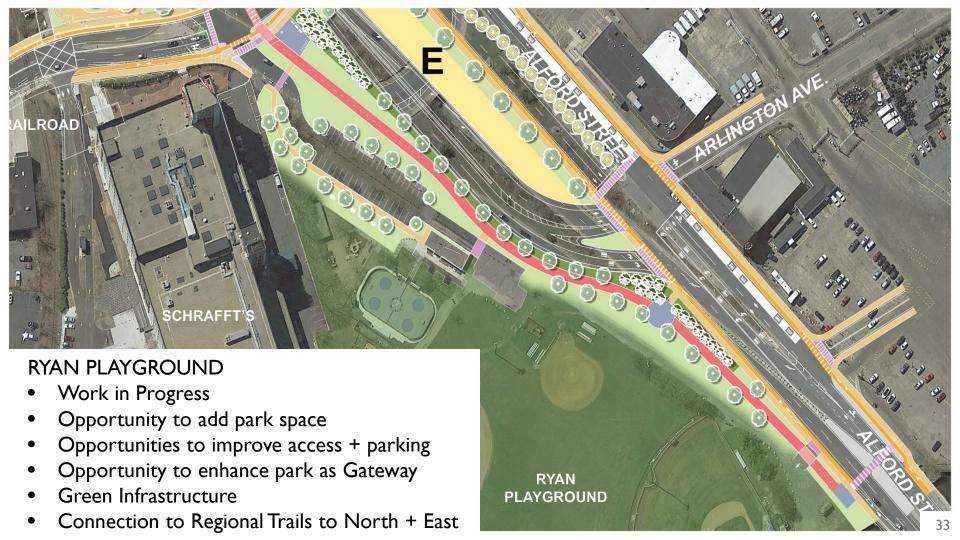


PARCEL A OPTIONS



#### RYAN PLAYGROUND









### **PUBLIC MEETING**