SEGMENT ONE: TREMONT TO CABOT

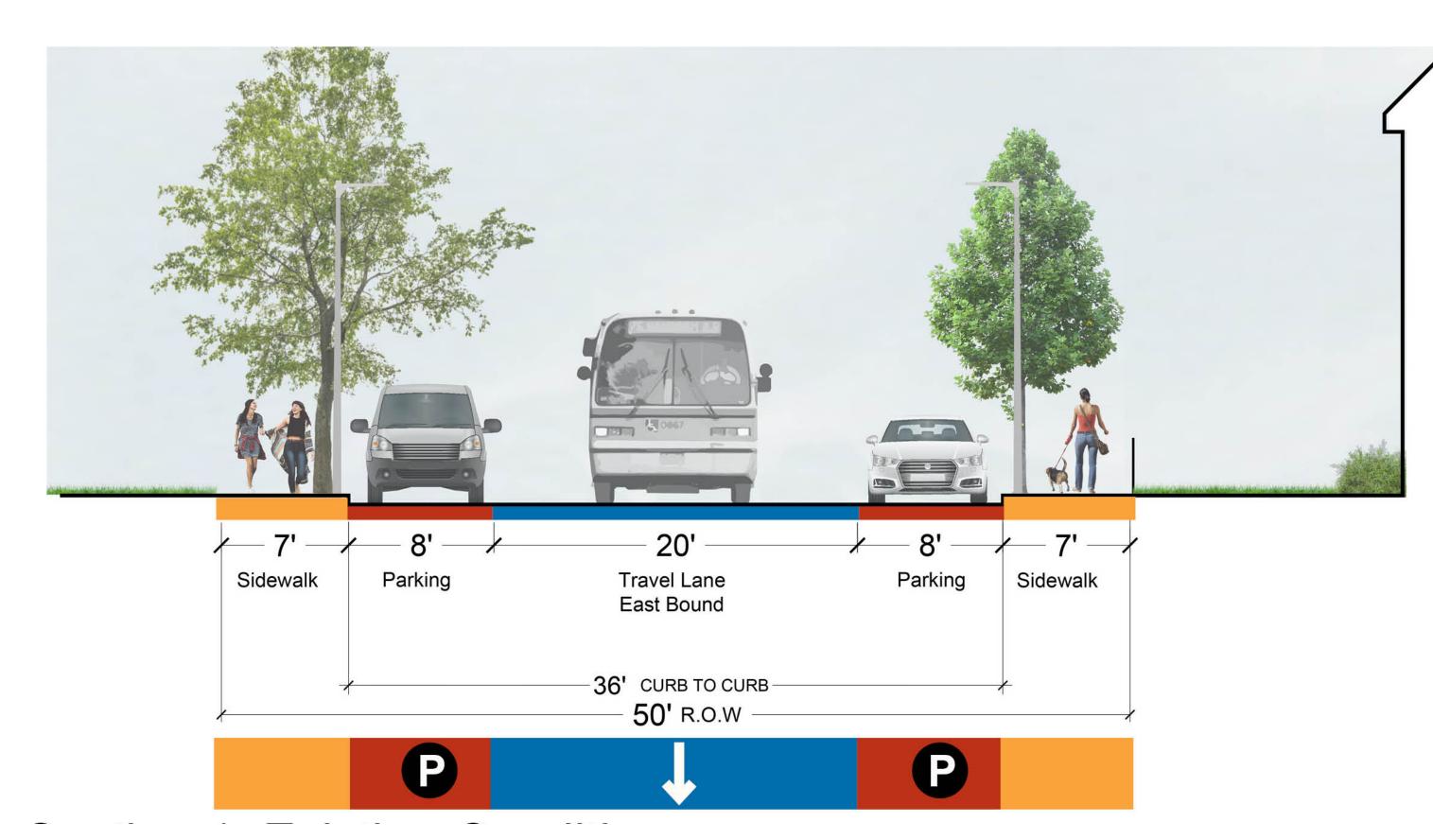
EXISTING CONDITIONS

Lack of Crosswalks
Sidewalks not ADA Compliant
Lack of Bicycle Facilities
Mature Street Trees
On-Street Parking: 34 Spaces
Parking Restrictions:

Tremont to Cabot: Resident Only Raynor to Raynor: Resident Only



Existing Conditions: Section



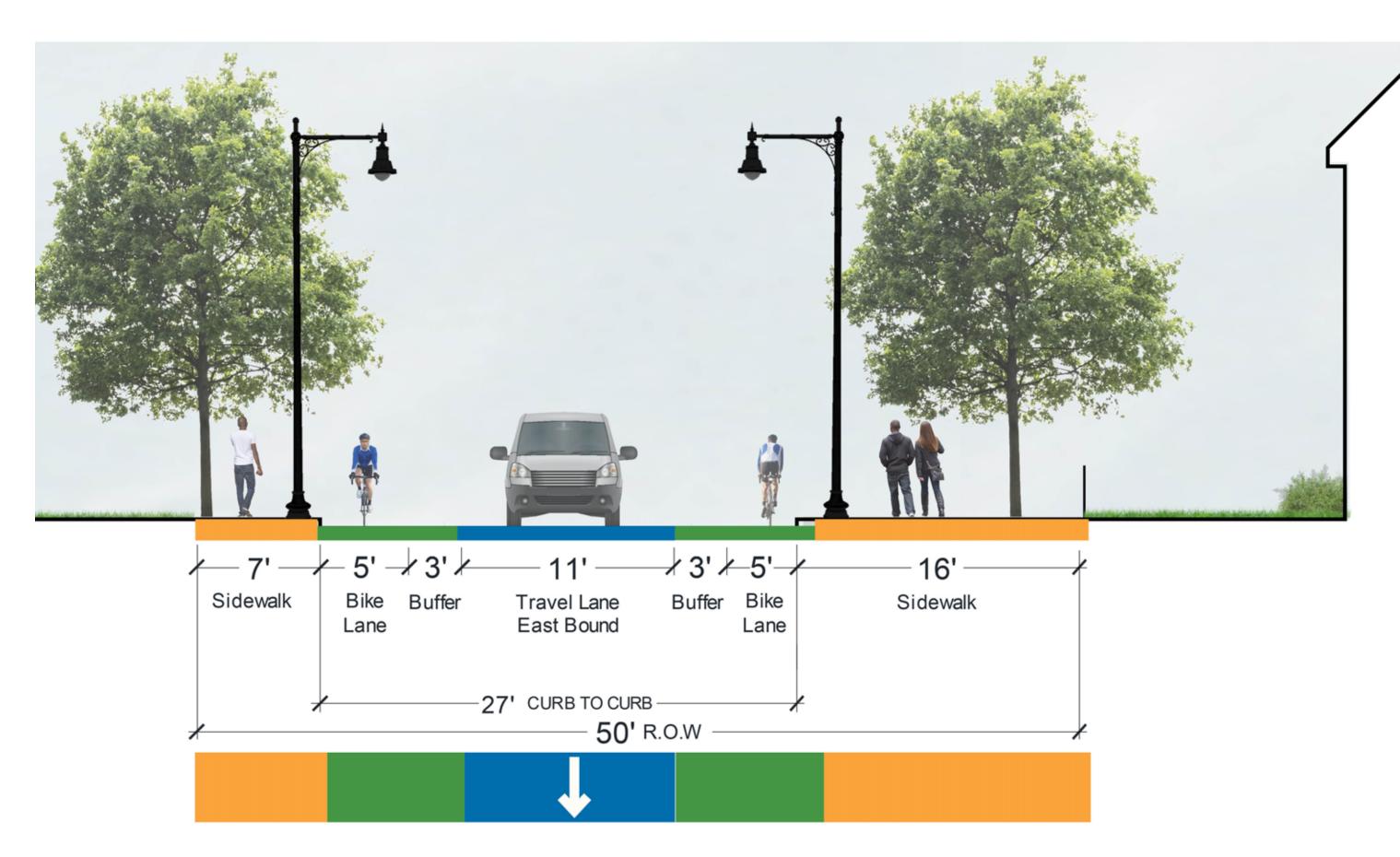
PREFERRED OPTION

Wider Sidewalk on North Side
Improved Crossing at Tremont Street
Raised Crossing at Raynor Circle
Accessible Sidewalks and Crosswalks
Curb Extensions
Protected Bike Lanes
New Trees (est.) 16
Bus Stop
Parking Loss: 29 Spaces
Parking Remaining: 5 Spaces



Preferred Option: Plan

Existing Conditions: Plan



Preferred Option: Section



















SEGMENT TWO: CABOT TO DEWITT

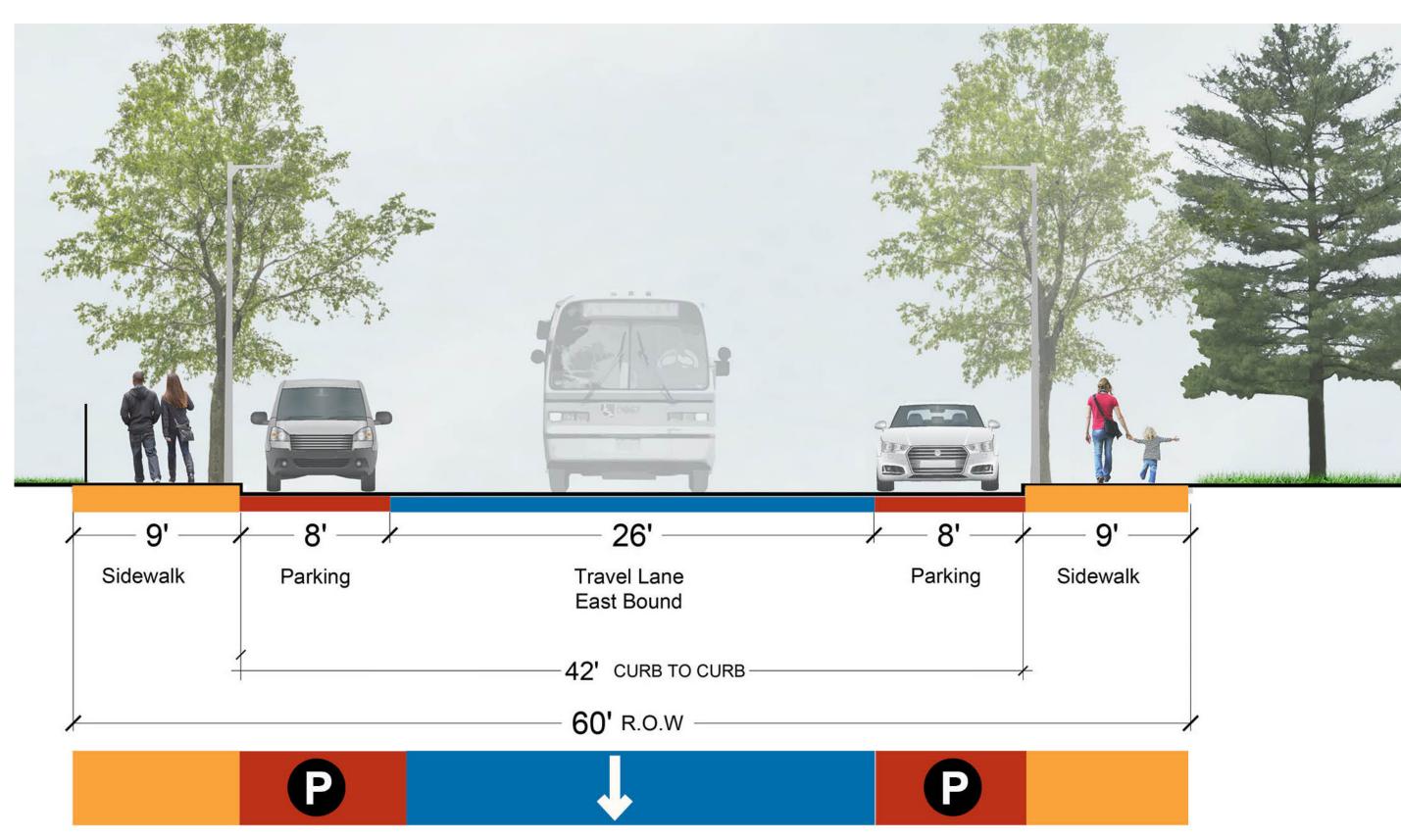
EXISTING CONDITIONS

Lack of Crosswalks Sidewalks in Poor Condition Lack of Bicycle Accommodations Mature Street Trees On-Street Parking: 47 Spaces Parking Restrictions:

Raynor to Sojourner Truth: Resident Only

Sojourner Truth to Dewitt: Resident Only



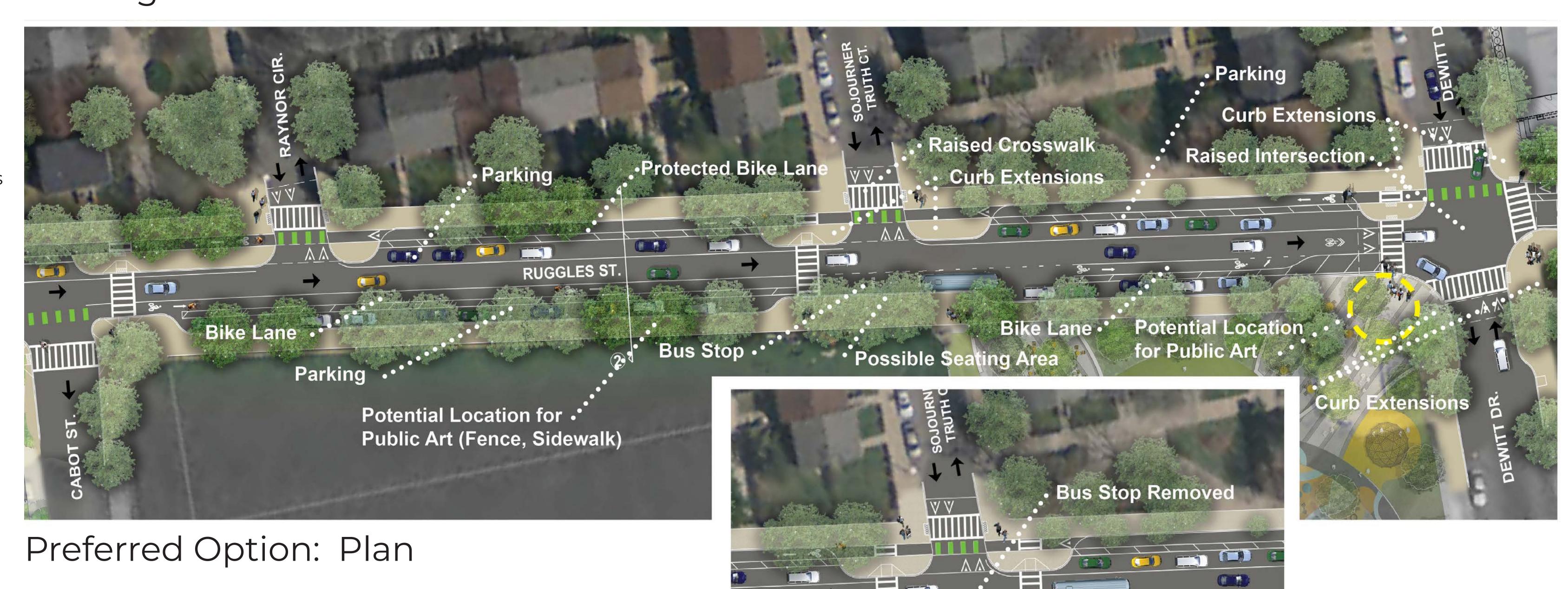


Existing Conditions: Section

PREFERRED OPTION

Wider Sidewalk along Park Raised Crossings at Raynor Circle and Sojourner Truth Court Accessible Sidewalks and Crosswalks Curb Extensions at All Intersections Protected Bike Lanes New Tree Planting (est.) 10 Bus Stop

Parking Loss: 15 Spaces Parking Remaining: 32 Spaces



-39' CURB TO CURB

Preferred Option: Section





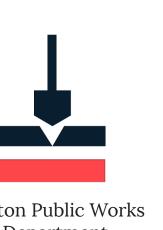


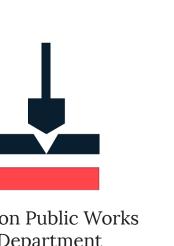














* Additional Crosswalk

SEGMENT THREE: DEWITT TO SHAWMUT

EXISTING CONDITIONS

Sidewalks in Poor Condition
Lack of Bicycle Accommodations
Bus Stop
On-Street Parking: 21 Spaces



7' 8' 10' 8' 7'
Sidewalk Parking Travel Lane Parking Sidewalk East Bound

26'CURB TO CURB

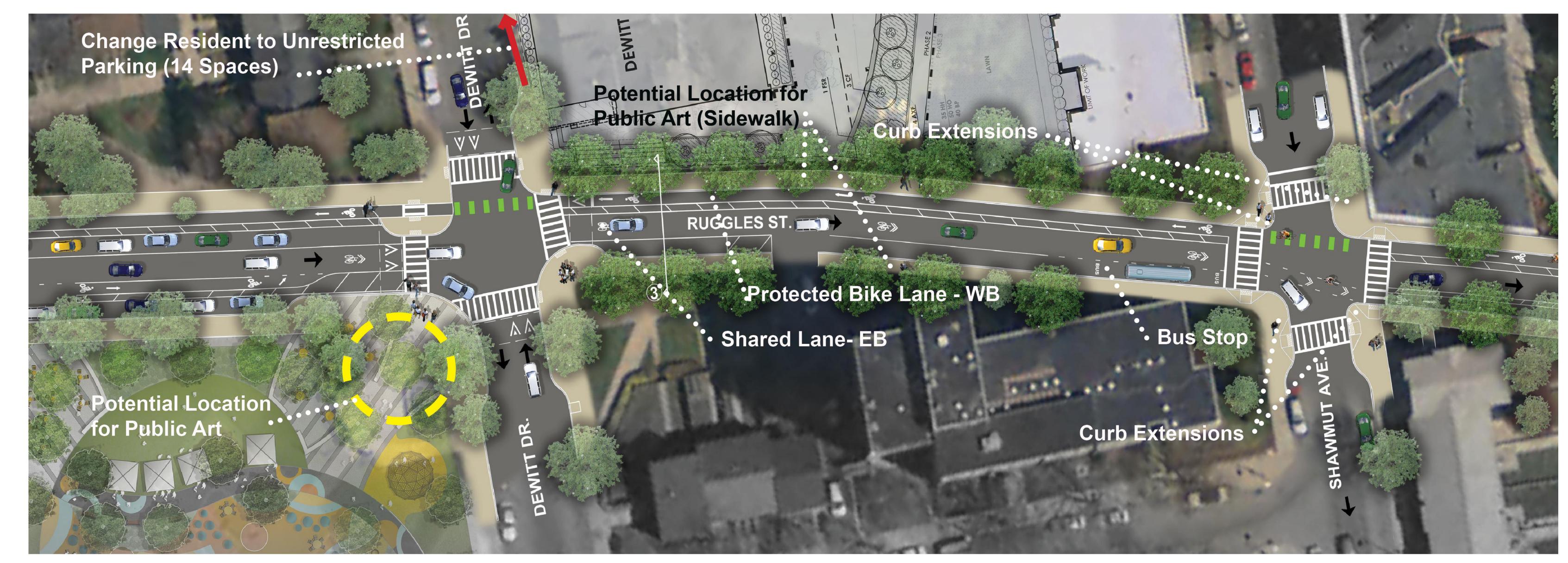
40' R.O.W

Existing Conditions: Section

Existing Conditions: Plan

PREFERRED OPTION

Accessible Sidewalks and Crosswalks
Curb Extensions at Shawmut Ave.
Buffered Bike Lane (WB)
Shared Lane (EB)
Bus Stop
Parking Loss: 14 Spaces
Parking Remaining: 7 Spaces
Add Unrestricted Parking
on Dewitt 14 Spaces



7' 7' 11' 3' 5' 7'
Sidewalk Parking Shared Travel Buffer Bike Lane
26'CURB TO CURB
40' R.O.W

Preferred Option: Section

Preferred Option: Plan






















SEGMENT FOUR: SHAWMUT TO WASHINGTON

EXISTING CONDITIONS

Two-way Traffic
Sidewalks not ADA Compliant
Lack of Bicycle Accommodations
Mature Street Trees
On-Street Parking: 14 Spaces



7' 9' 9' 8' 7'
Sidewalk Travel Lane Travel Lane Parking Sidewalk
East Bound West Bound

26' CURB TO CURB

40' R.O.W

Existing Conditions: Section

Existing Conditions: Plan

PREFERRED OPTION

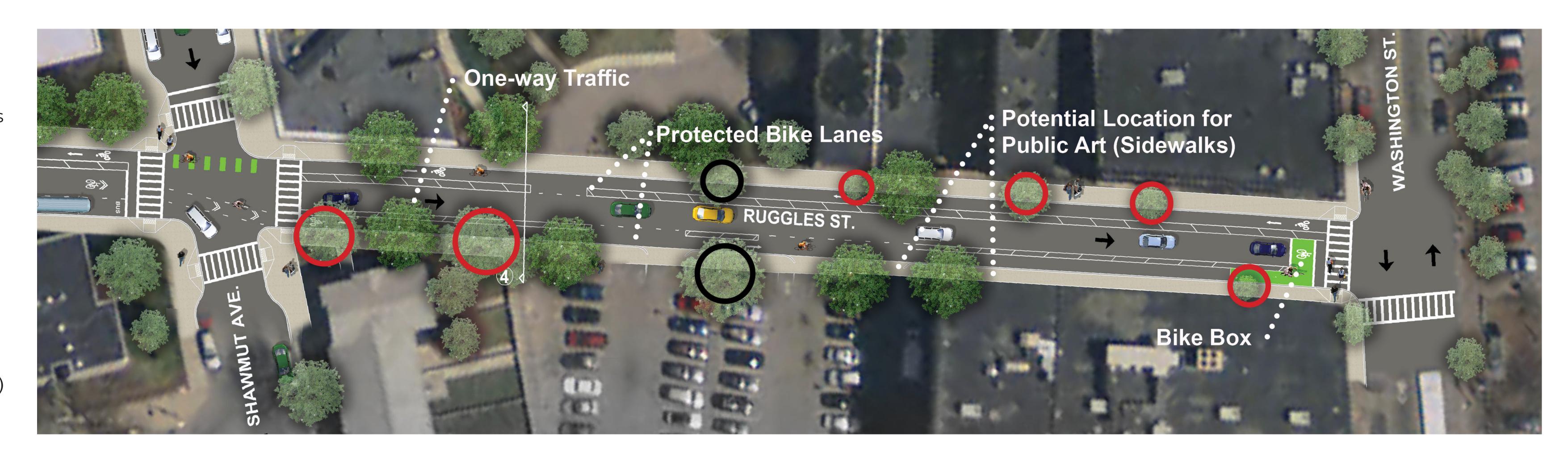
One-Way Traffic: Eastbound
Accessible Sidewalks and Crosswalks
Buffered Bike Lanes
Bike Box
Tree Loss (Code Compliance): 6

New Trees (est.): 14
Parking Loss: 14 Spaces

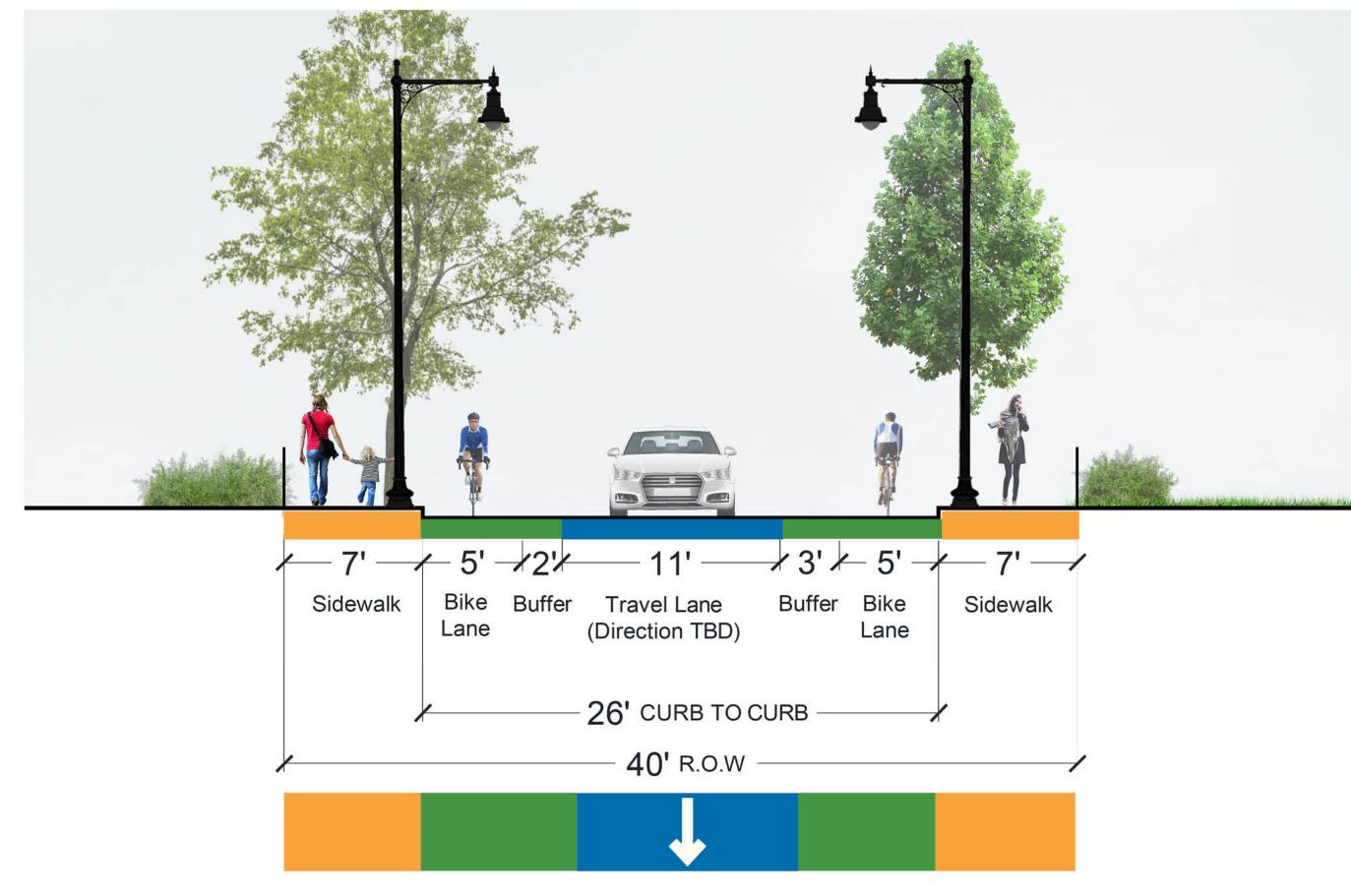
Parking Remaining: 0 Spaces

Tree to be Removed

Tree to be Removed (unhealthy)



Preferred Option: Plan



Preferred Option: Section









