RUGGLES STREET RECONSTRUCTION

TREMONT STREET TO WASHINGTON STREET

AUGUST 23, 2018





WELCOME AND INTRODUCTION: Meeting Agenda

Welcome and Introduction

5 Minutes

May 2018 Meeting Feedback and Responses

25 Minutes

Open House

60 Minutes

- Visit Stations
- Provide Feedback

WELCOME AND INTRODUCTION: Project Team



Zach Wassmouth, Project Manager Public Works Department



Boston Transportation Department



Boston Parks and Recreation



Boston Planning and Development Agency



Boston Housing Authority



Boston Arts and Culture Department



Boston Department of Neighborhood Development

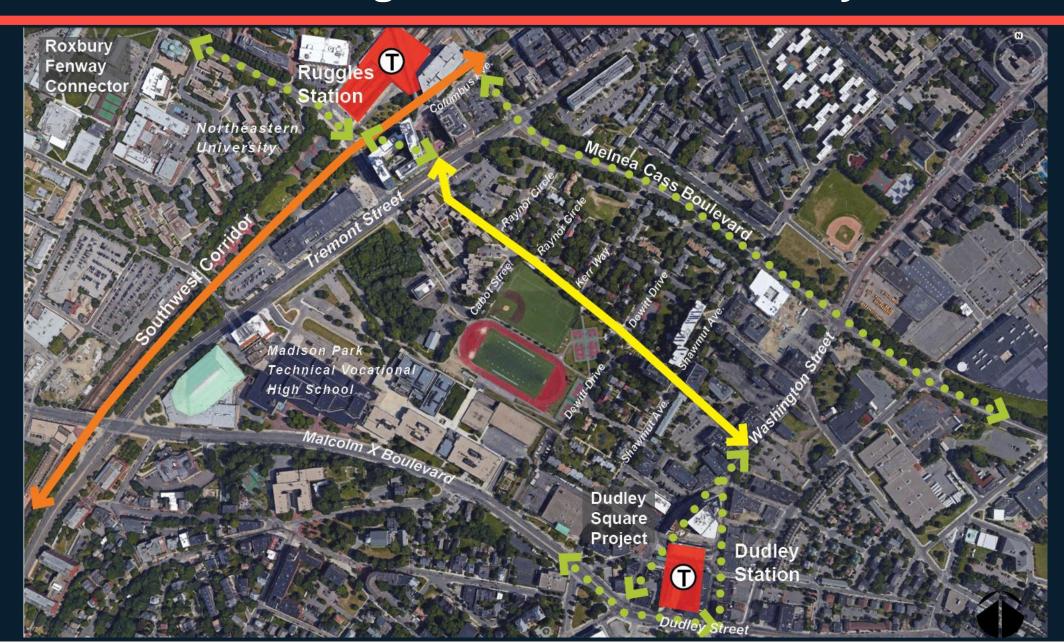


Boston Disabilities Commission

PROJECT PURPOSE

- Create a Safe and Complete Neighborhood Street
 - Safe and Attractive Walking Environment
 - Comfortable Bicycling for All Ages and Abilities
 - Walking and Bicycling Connections to Neighborhood
 Gathering Places, Ruggles/Dudley Stations, SW Corridor
 - Calm Traffic
 - Improve Lighting and Landscaping

RUGGLES STREET: Neighborhood Connectivity



BALANCING OPPORTUNITIES AND INTERESTS

- Pedestrians
- Bikes
- Transit
- Cars
- Green Space



Summary of Responses to Ruggles St. Design Concepts



May 16th Open House

Discussions at Open House stations;

24 Completed Surveys

- 11 mailed/handed in
- 13 completed online

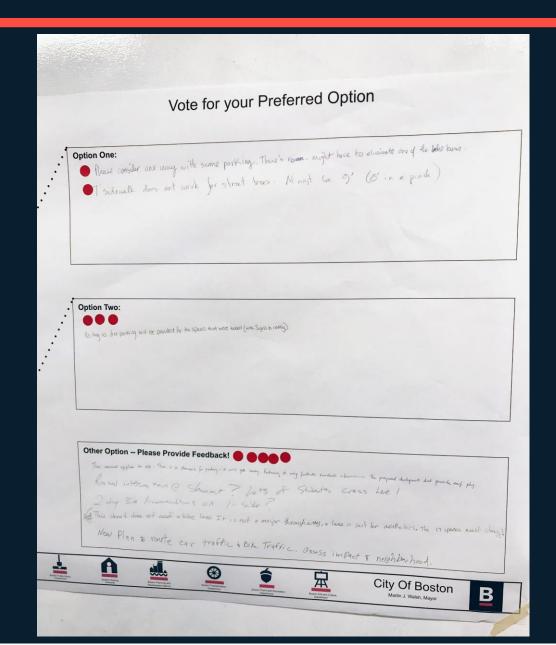
Letter signed by 82 Residents

1. PREVIOUS PLANS FOR RUGGLES STREET?



We have incorporated all feasible design ideas into the current alternatives.

SUMMARY OF PUBLIC COMMENTS

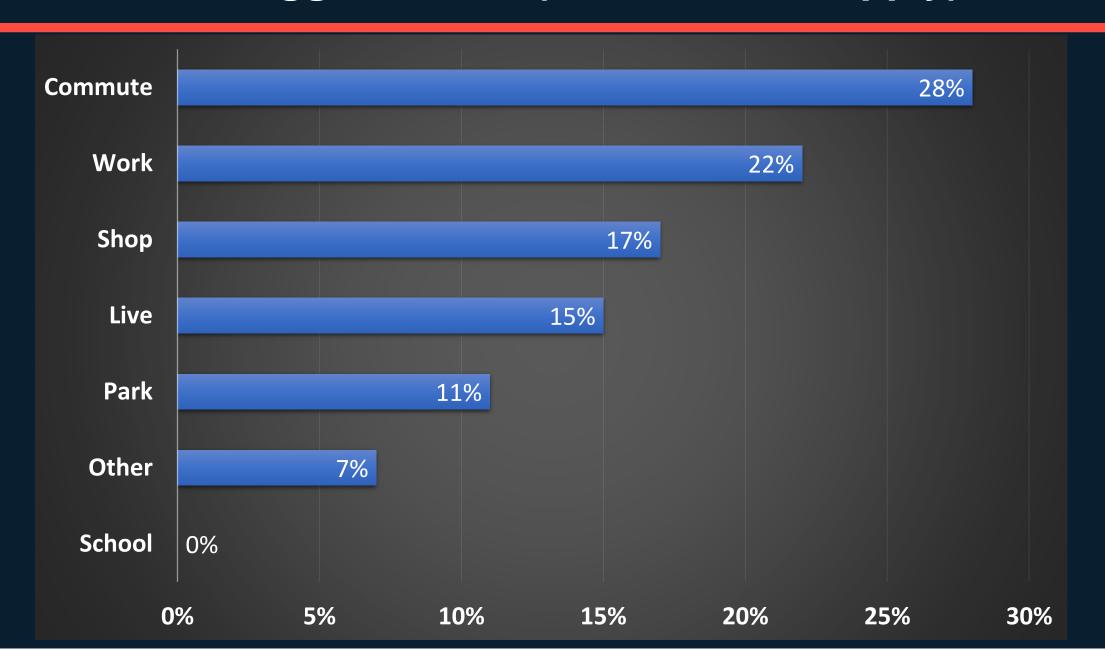




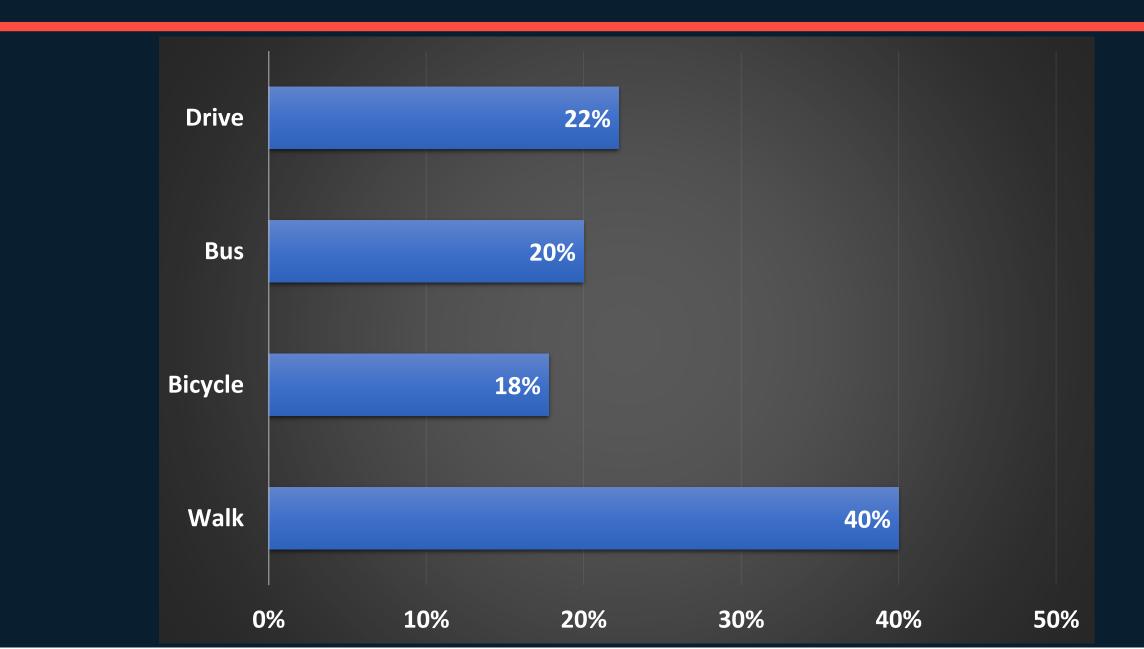
Letter Signed by 82 Residents

- Improve Traffic Calming
- Increase Frequency and Visibility of Crosswalks
- Incorporate Public Art and Place-making Features
- Increase Seating Areas along Ruggles Street
- Improve Safety and Security (Lighting)

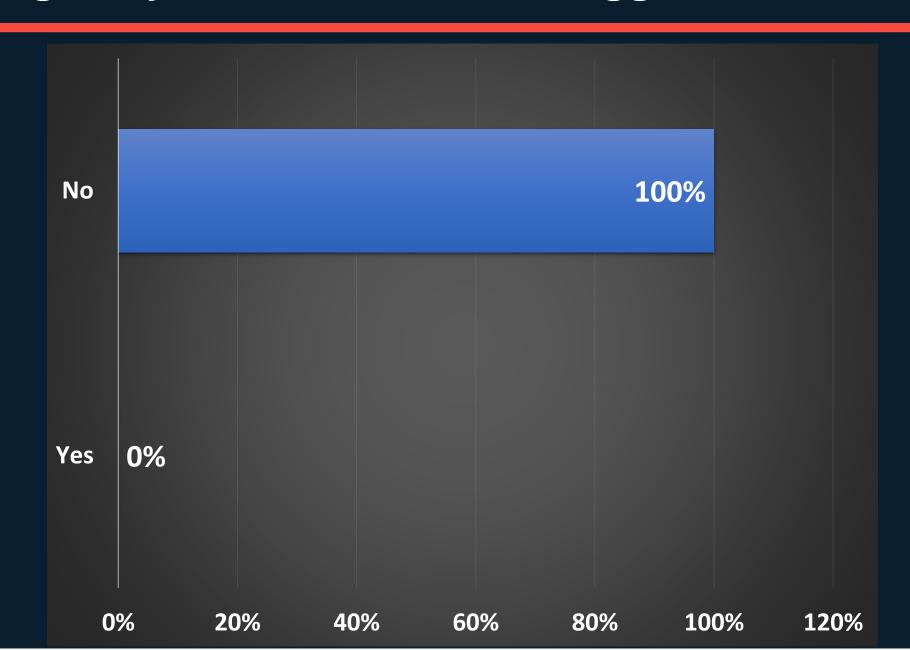
My Interest in Ruggles Street (Check all that apply)



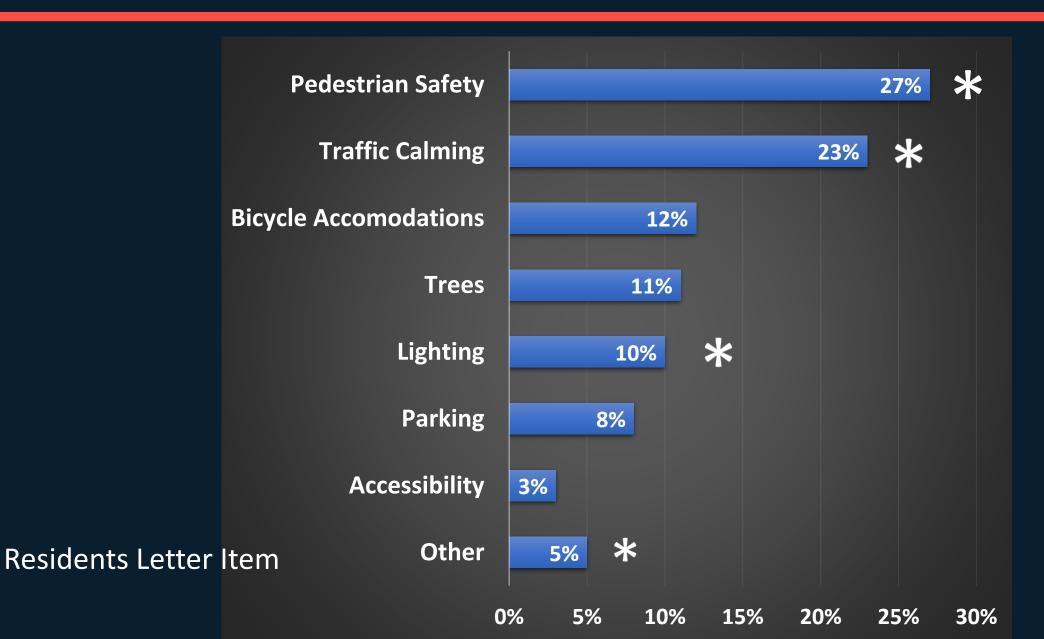
How do you Travel along Ruggles Street (Check all that apply)




Do you Regularly Park a Vehicle on Ruggles Street?




Most Important Design Elements




PEDESTRIAN SAFETY and TRAFFIC CALMING







Curb Extensions
Raised Crosswalk
Narrowed Travel Lanes




Raised Intersection

BICYCLE ACCOMMODATIONS



Protected Contra Flow Bike

Lane
Raised Bike Crossings



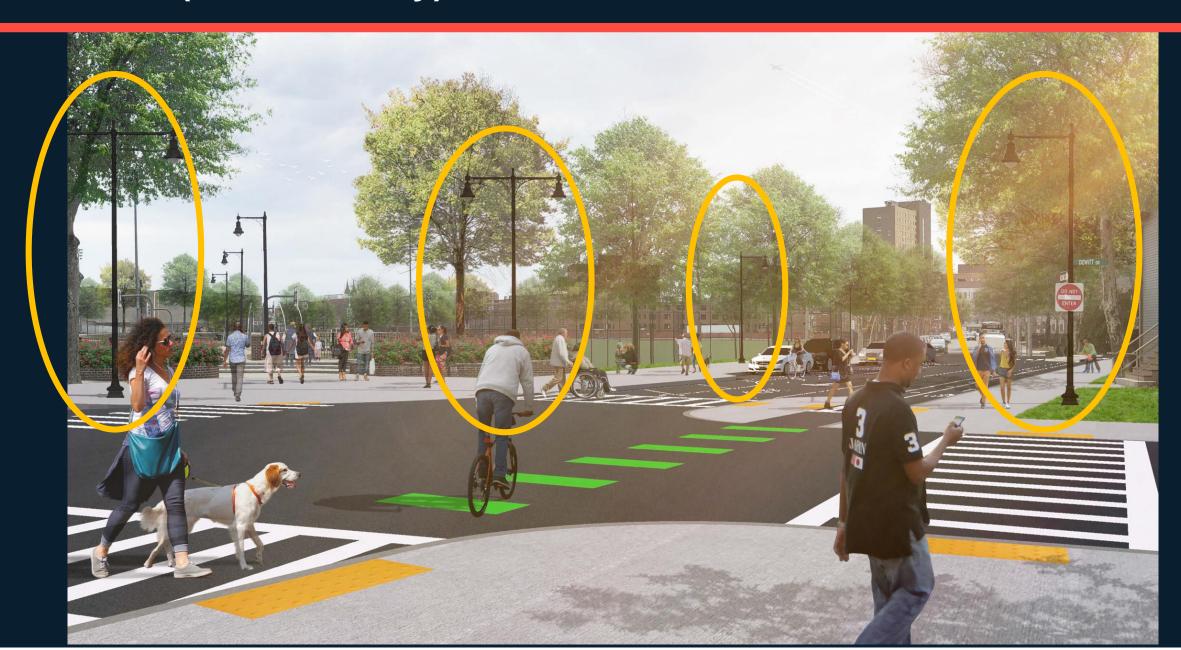
Protected Bike Lanes
Bike Lanes
Sharrows
Bike Box

STREET TREES



Wider Sidewalk along the Church and Park Frontage to Protect Trees Improved Street Tree Planting in Other Areas

LIGHTING (Public Safety)

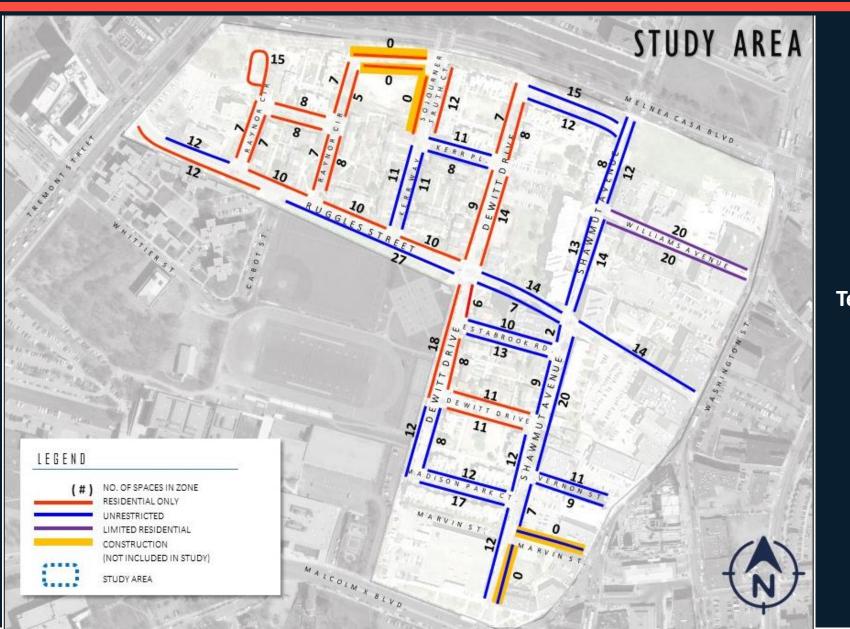


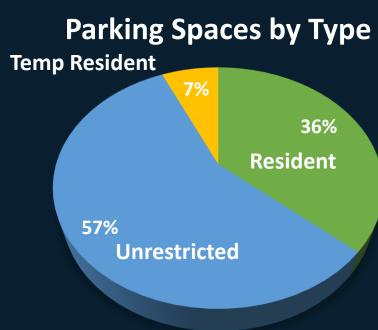
PARKING

Parking Utilization Results

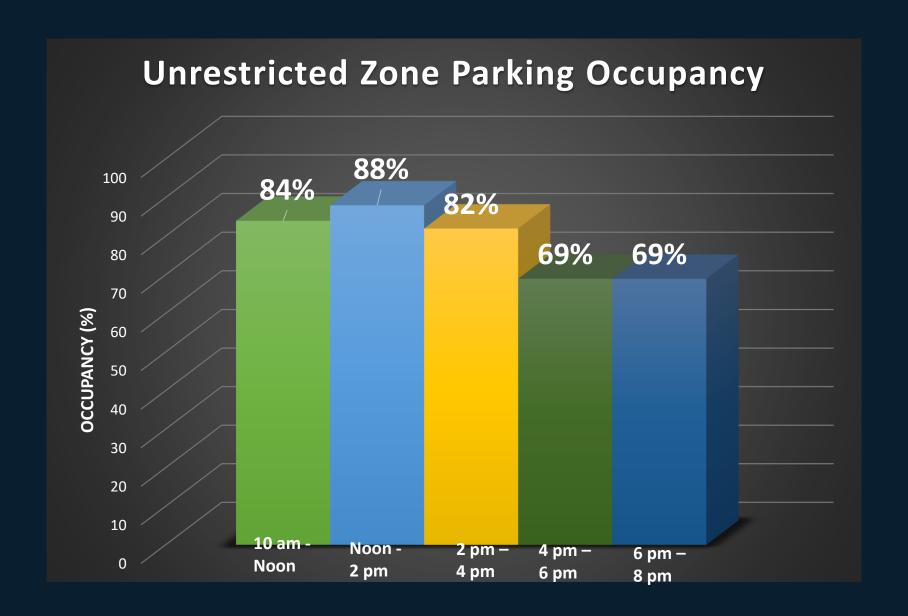
Recommended Parking Zone Adjustment

Parking Utilization Survey Results: On-Street Parking





Parking Utilization Survey Results



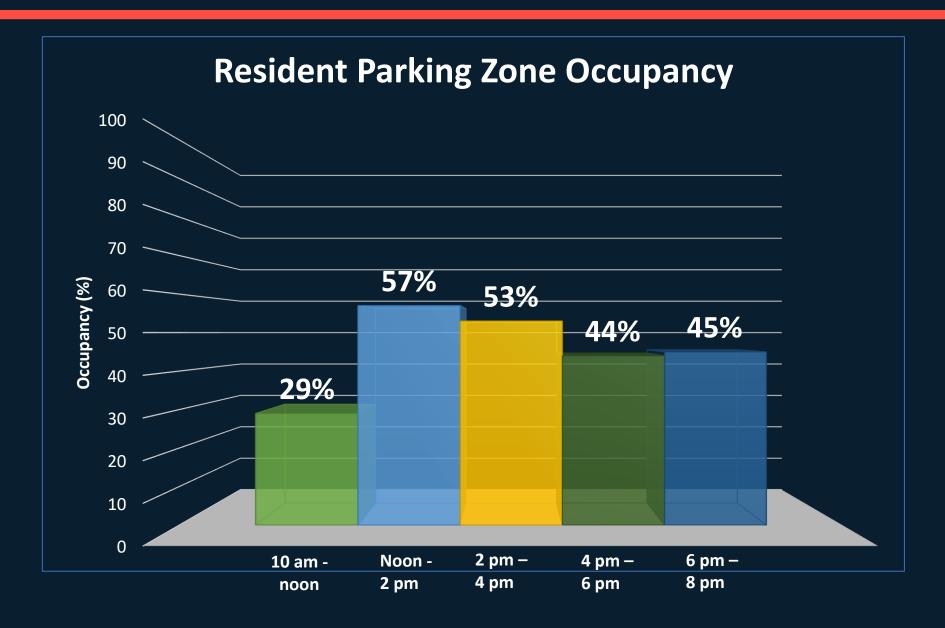
Peak: Noon- 2PM

Average AM: 85%

Average PM: 69%

June 12, 2018

Parking Utilization Survey Results

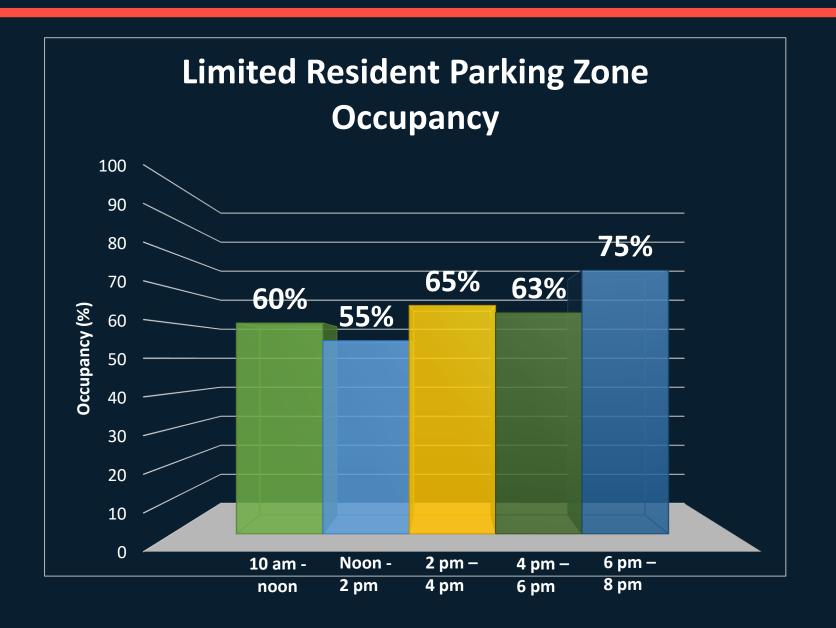


Peak: Noon- 2PM Average AM: 46%

Average PM: 45%

June 12, 2018

Parking Utilization Survey Results



Peak: 6 PM – 8PM Average AM: 60%

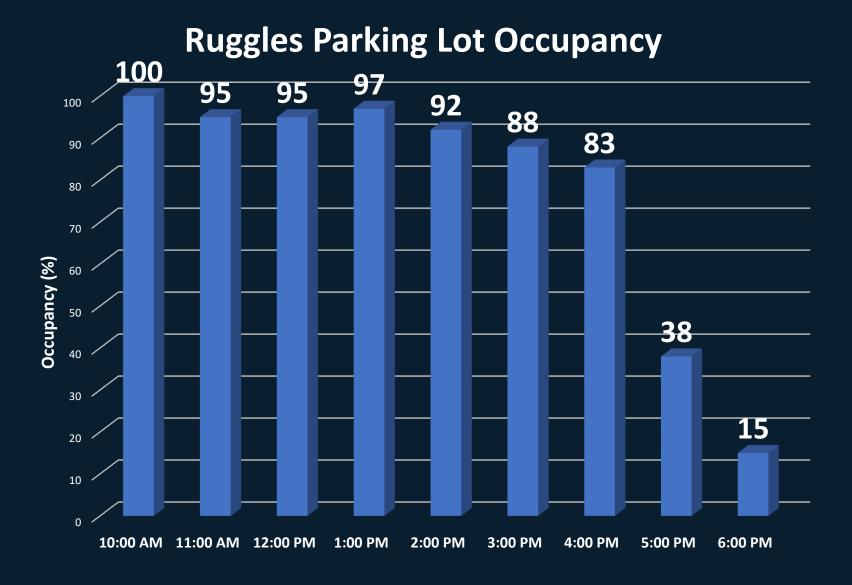
Average PM: 69%

June 12, 2018

License Plate Inventory Results

66% of cars parked on the street are from out of Roxbury Zip Codes

Ruggles Municipal Lot Utilization Survey Results




Peak: 10 AM


Average AM: 93%

Average PM: 27%

ACCESSIBILITY



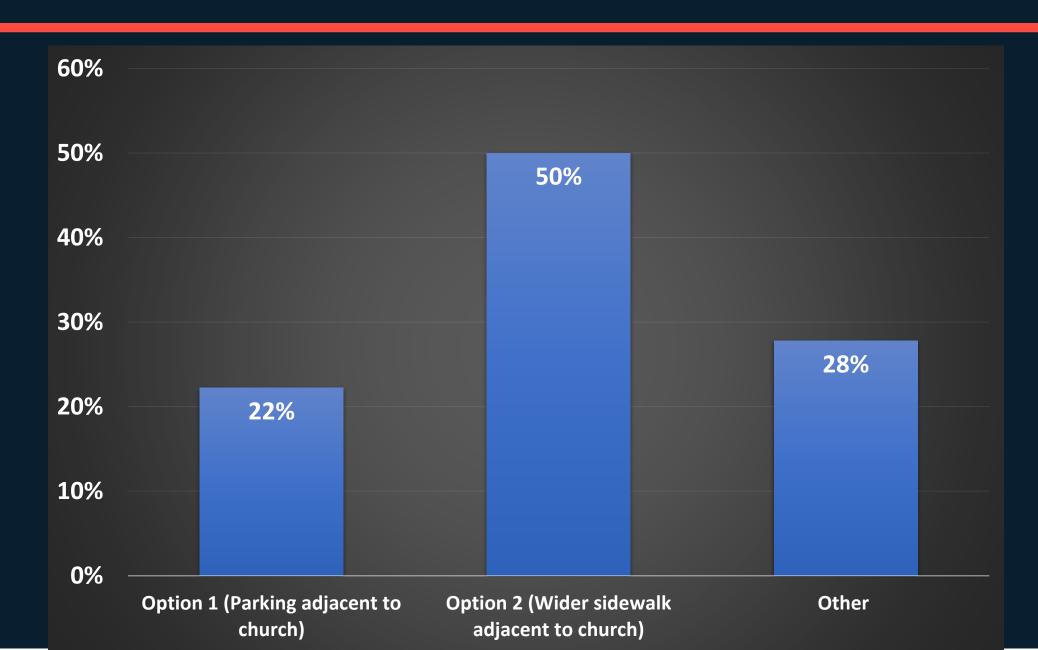
PUBLIC ART AND AMENITIES

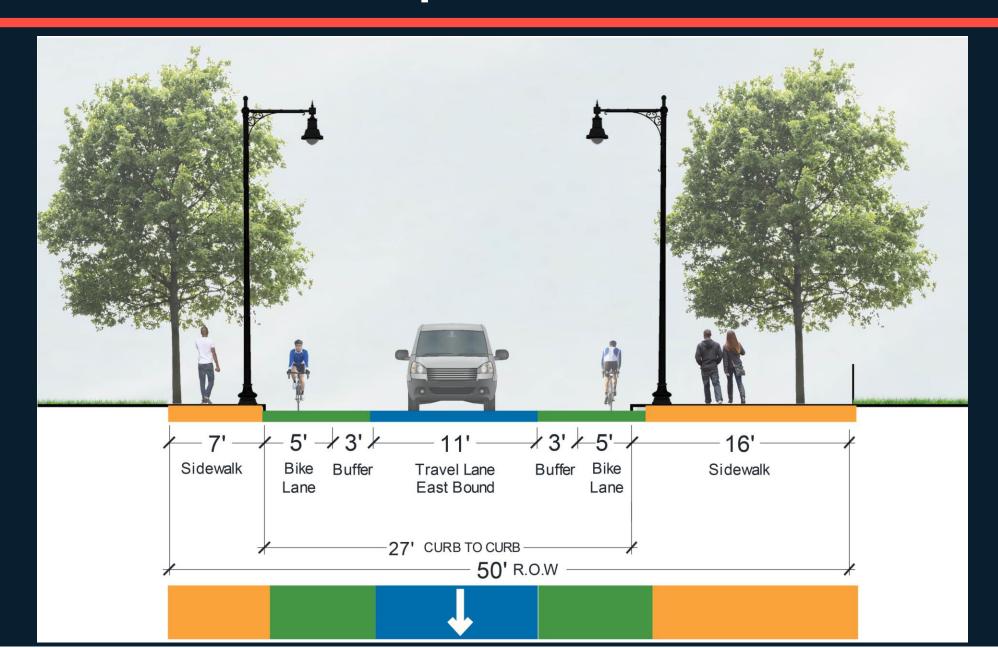


We are working with property owners (MPDC and Boston Parks) to tie art into the project. Some possibilities include:

- Art along the fence at the park
- Murals
- Sculptures
- Sidewalk Design
- Street Furniture


SEGMENT 1 PREFERENCES: Tremont to Cabot








Parking Loss 29 spaces
Parking Remaining 5 spaces
Street Tree Planting 16 new trees (est.)

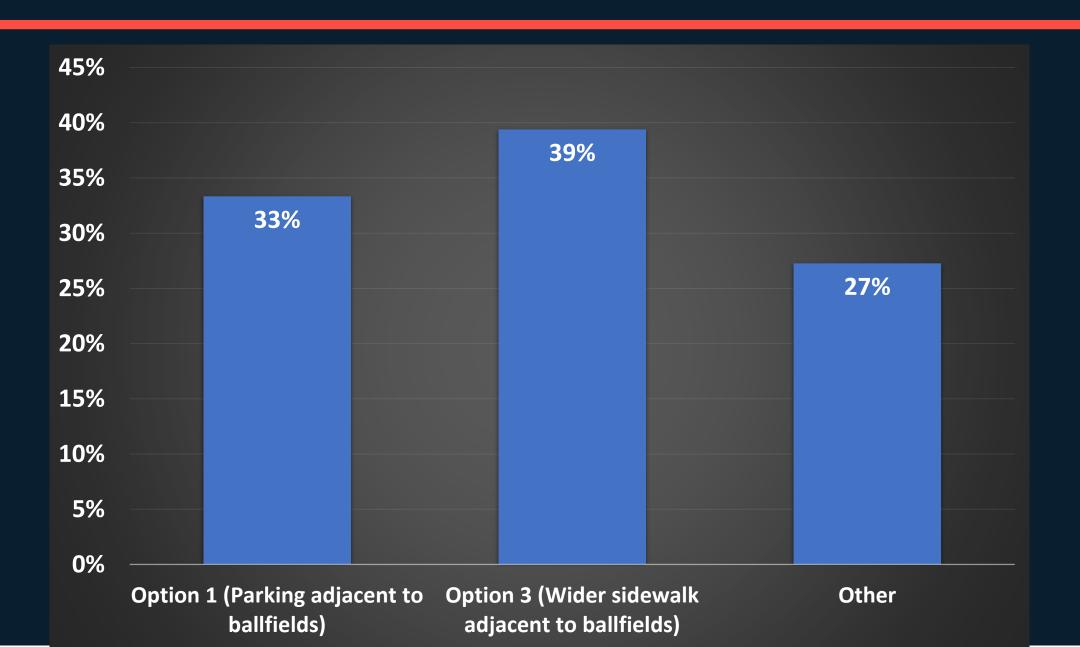




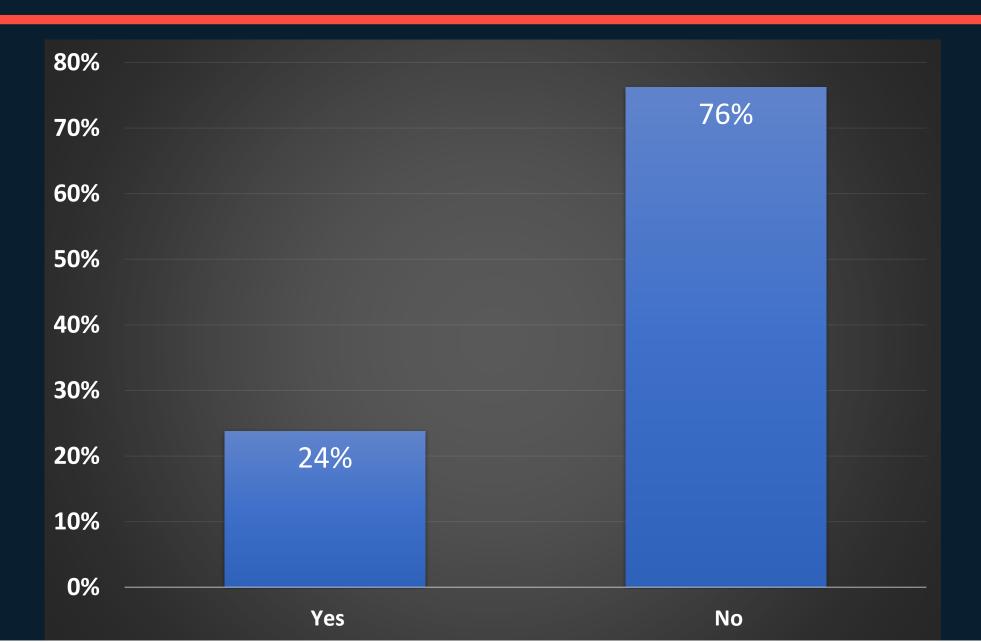


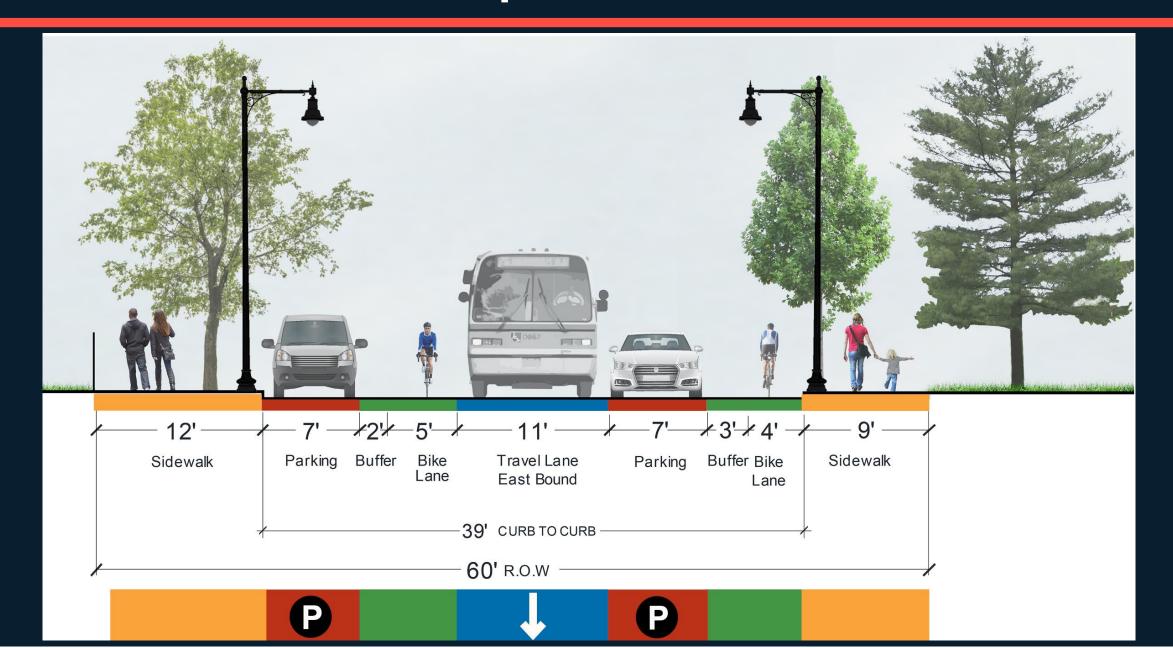
Consideration for Vertical Separation

SEGMENT 2 PREFERENCES: Cabot to Dewitt



Do you use the Bus Stop at Madison Park?







Additional Crosswalk

Note: Bus stop changes require MBTA coordination

Average Boardings: 22 passengers per day

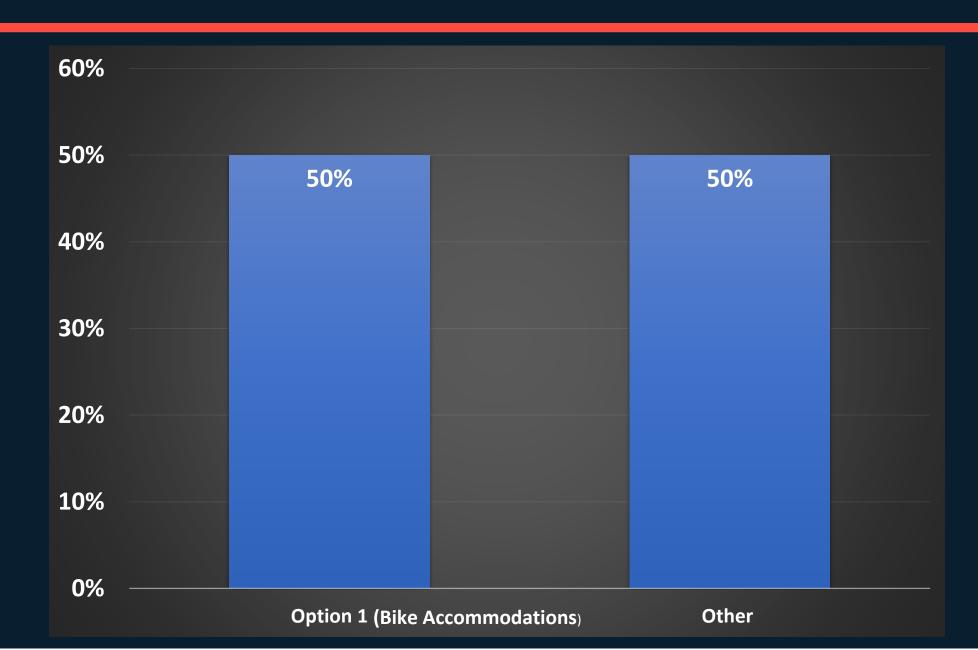
Parking Loss: 11 spaces

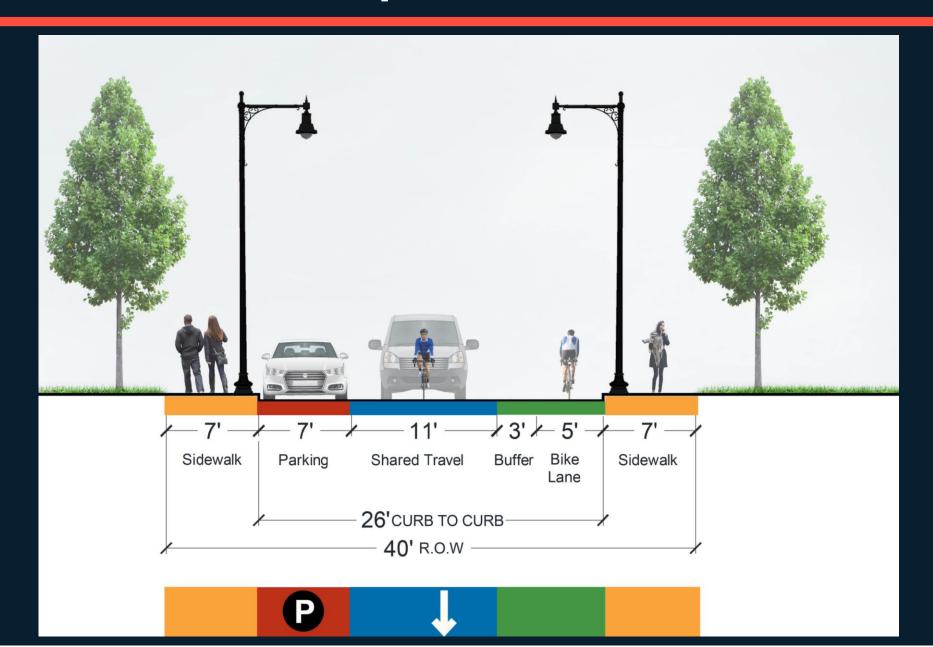
Parking Remaining: 36 spaces

Trees (new): 10 (est.)



SEGMENT 3 PREFERENCES: Dewitt to Shawmut



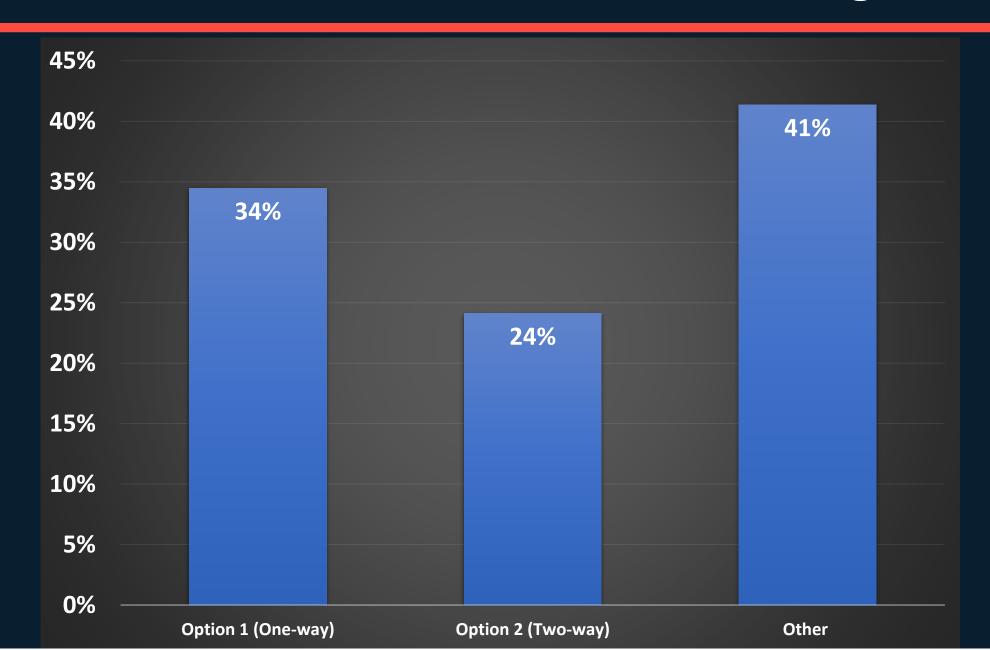


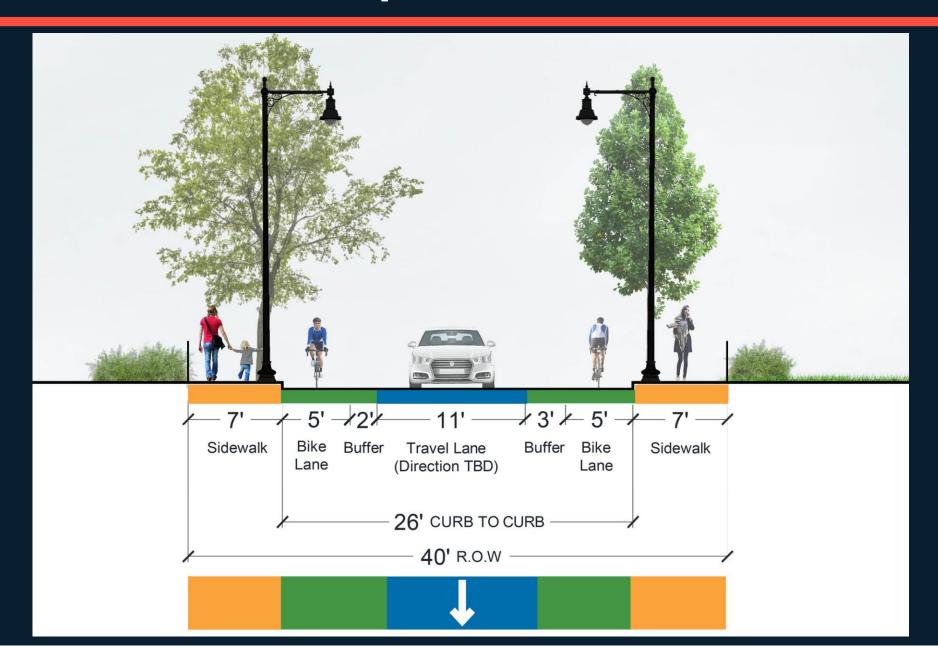


Unrestricted Parking Loss on Ruggles Unrestricted Parking Added on Dewitt Parking Remaining on Ruggles

14 spaces14 spaces7 spaces

SEGMENT 4 PREFERENCES: Shawmut to Washington





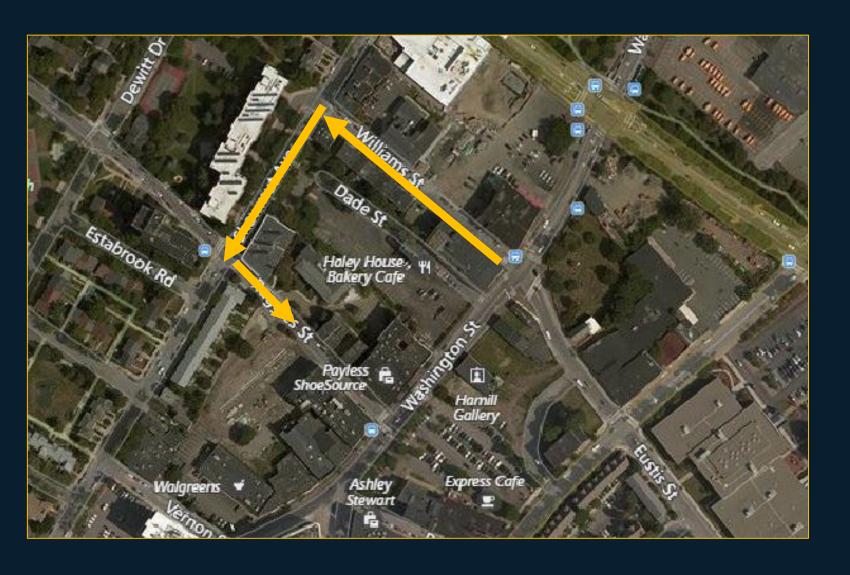
SEGMENT 4 Preferred Option: One-way Traffic



0 spaces

Preferred Direction: Eastbound
Parking Loss 14 spaces Parking Remaining
Tree Loss (Code) 6 Trees (2 dead)
Tree Planting Potential: 14 (est.)

SEGMENT 4 Preferred Option: One-way Traffic



Traffic Routing and Wayfinding Signs for Public Parking Lot Access from Washington Street

ANTICIPATED PROJECT SCHEDULE

Public Meeting No.1 May 2018

Public Meeting No. 2 August 2018

Public Meeting No. 3 October 2018

Design/Engineering Nov. 2018 – Oct. 2019

Construction Spring 2020 - 2021

OPEN HOUSE



Visit Stations (Traffic Calming & Pedestrian Safety, Bicycling, Beautification, Public Safety)
Review Design Recommendations
Provide Feedback

CONTACT INFORMATION

Project Manager
Zachary Wassmouth
Chief Design Engineer

Boston Public Works Department

T: 617-635-4953

E: zachary.wassmouth@boston.gov



Website:

keepbostonmoving.org/portfolio/ruggles-street/