RUGGLES STREET RECONSTRUCTION

TREMONT STREET TO WASHINGTON STREET

SEPTEMBER 4, 2019





RUGGLES PROJECT UPDATE MEETING AGENDA

September 4, 2019 6:00 PM

Welcome and Introduction

Presentation

Stations and Discussion

5 Minutes

25 Minutes

60 Minutes

RUGGLES STREET REDESIGN: Public Meetings



May 16, 2018 Open House #1

August 23, 2018Open House #2



October 15, 2018 Walking Tour

November 15, 2018 Open House #3

FEEDBACK RECEIVED SINCE OUR LAST MEETING



TRAFFIC FLOW: What We Heard

WORKSHOP SURVEY, November 2018

Concerns with one-way:

- Difficulty making a left from Williams to Shawmut
- Concern about more traffic on Williams

Concerns with two-way:

Delay at Shawmut and Washington Intersections

RESIDENT INPUT: March 19, 2019 Letter

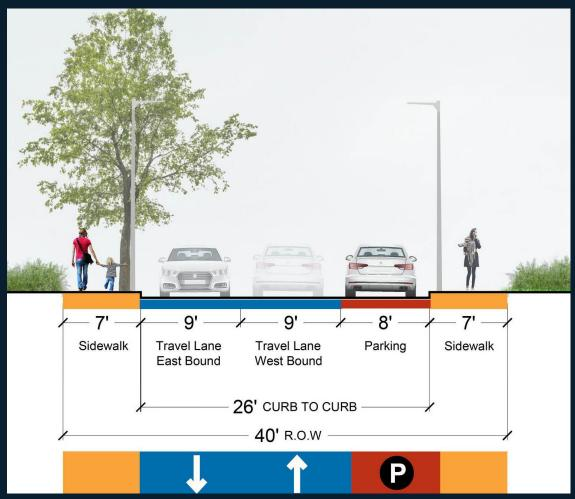
- 1. Maintain two-way traffic between Shawmut and Washington
- 2. Concerns regarding wrong-way traffic on Ruggles from Sojourner Truth Ct.
 - How will the new design prevent wrong-way traffic?
 - What can be done to prevent this now?
- 3. Revisit configuration of travel / parking / bike lanes
 - Suggest bike lane between travel lane and parking
- 4. Emphasize enforcement of parking restrictions
- 5. Support and desire for more traffic calming features

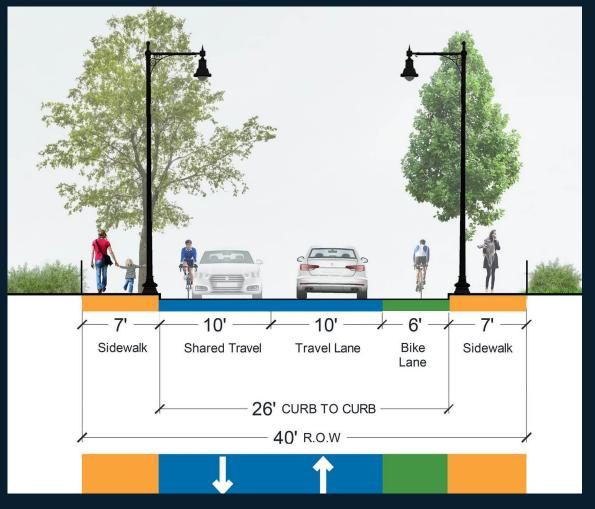
RESPONSE TO COMMUNITY FEEDBACK

- Traffic Flow / Proposed One-Way Section
- Wrong Way Traffic
- Lane Configuration
- Parking Enforcement
- Traffic Calming

TRAFFIC FLOW / ONE WAY : Overview: Street Section

Shawmut to Washington



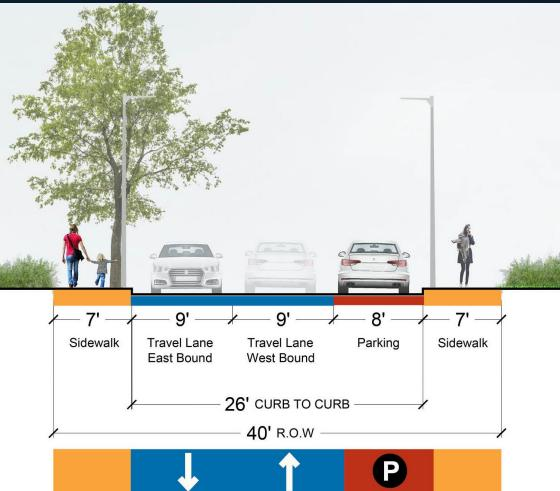


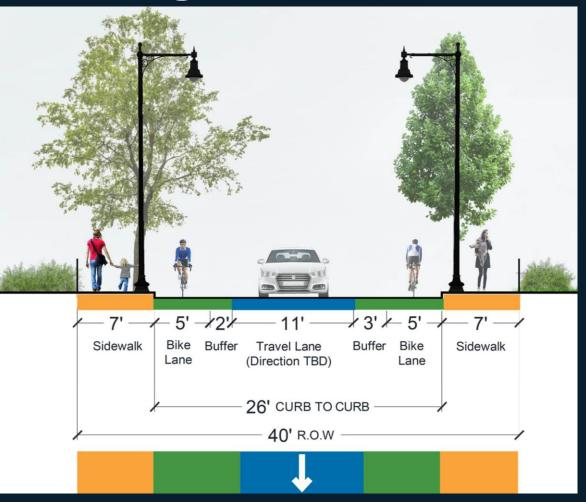
Existing

Two-Way Flow

TRAFFIC FLOW / ONE WAY : Overview: Street Section

Shawmut to Washington



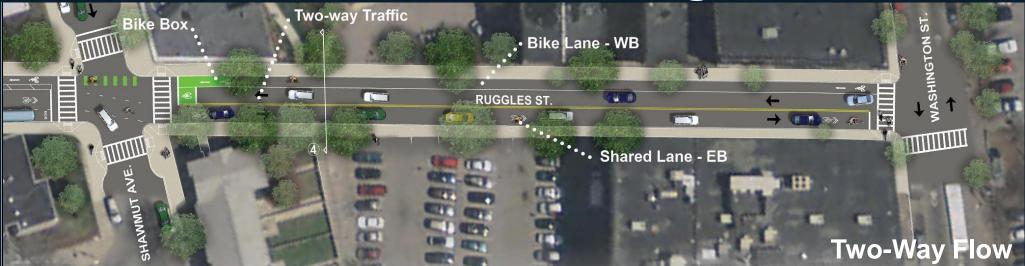


Existing

One-Way Flow

TRAFFIC FLOW / ONE WAY : Overview: Street Plan

Shawmut to Washington





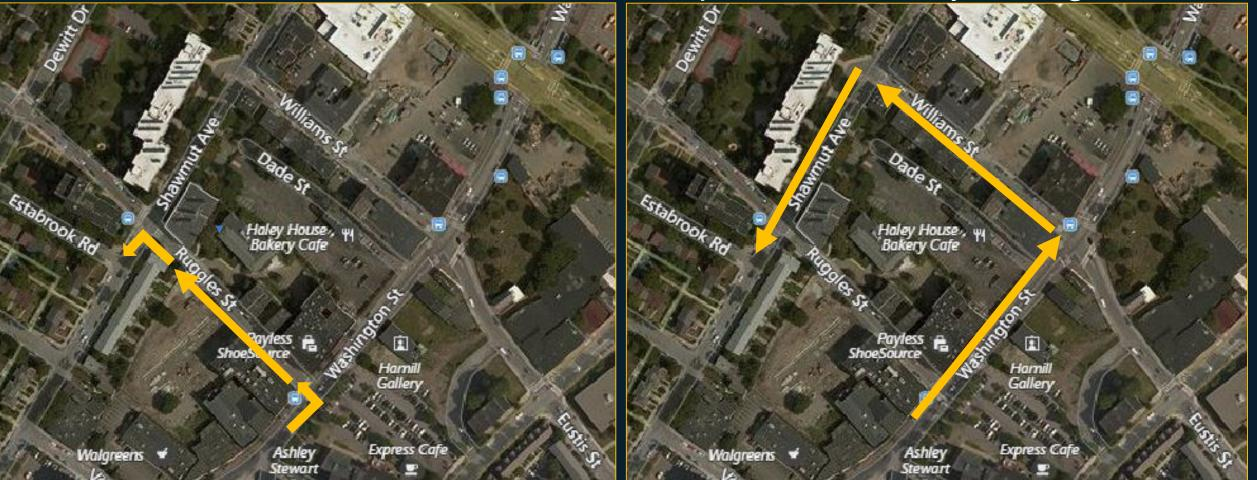
TRAFFIC FLOW / ONE WAY : Travel Time Comparison



2 Minutes Estimated Travel Times: Southbound

TRAFFIC FLOW / ONE WAY : Travel Time Comparison

Existing Two-Way Configuration



Proposed One-Way Configuration

1 to 2 Minutes 2 to 3 Minutes Estimated Travel Times: Northbound

TRAFFIC FLOW / ONE WAY: Transit Delay



Left turns onto Ruggles from Washington cause delay for transit services on Washington Street including the Silver Line.

TRAFFIC FLOW / ONE WAY : Peak Hour Conditions

Williams Street:

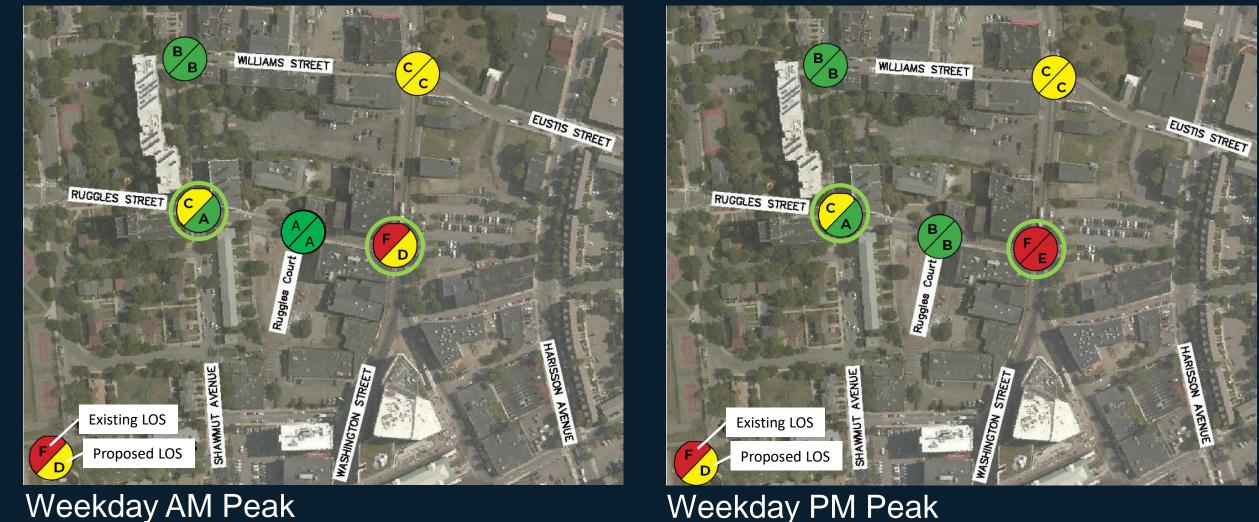
+ Additional vehicles <2 vehicles / minute

Ruggles Street:

- Fewer vehicles approx. 1 vehicle / minute

TRAFFIC FLOW / ONE WAY : Intersection Operations (LOS)

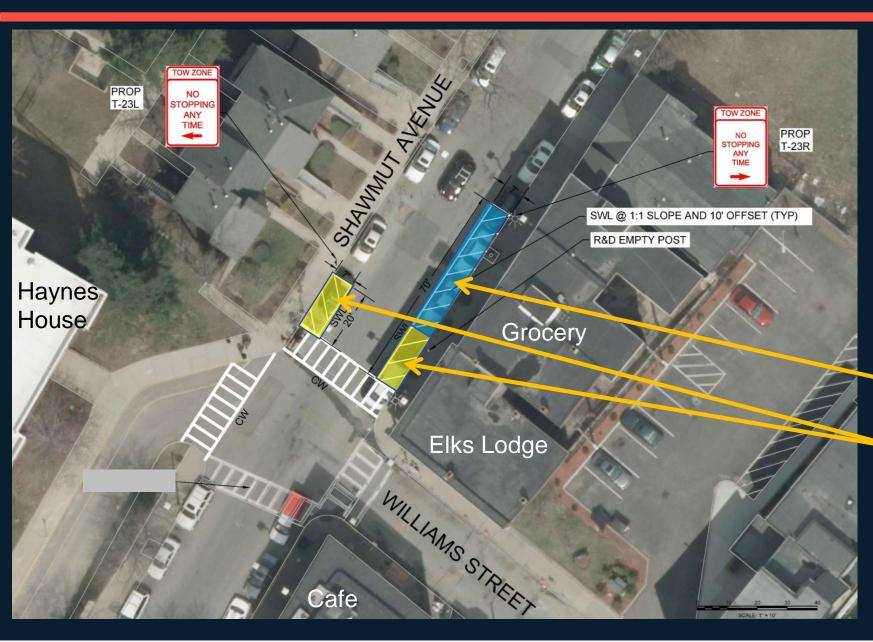
One-Way Flow Improves Operations at Two Intersections



Weekday AM Peak

LOS= Level of Service or Delay

TRAFFIC FLOW / ONE WAY : Intersection Improvements

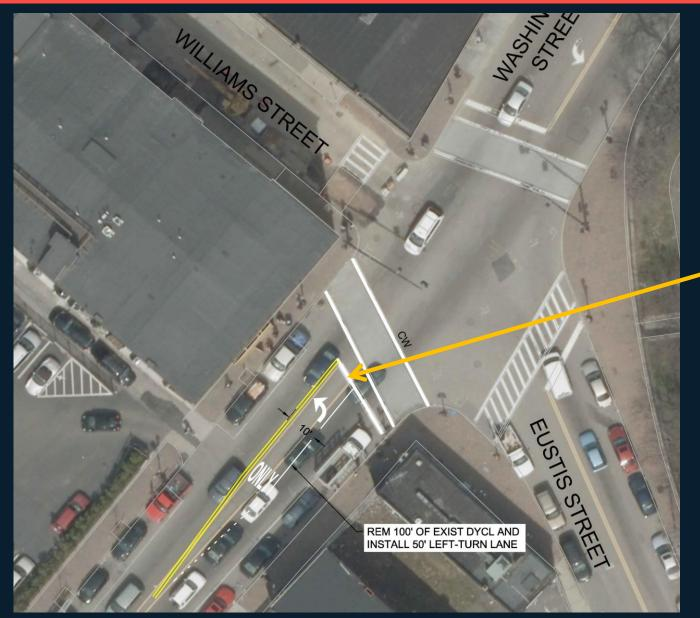




Remove 3 Parking Spaces for Improved Sight Distance Remove 2 Parking Spaces For New Crosswalk Location

Williams at Shawmut

TRAFFIC FLOW / ONE WAY : Intersection Improvements

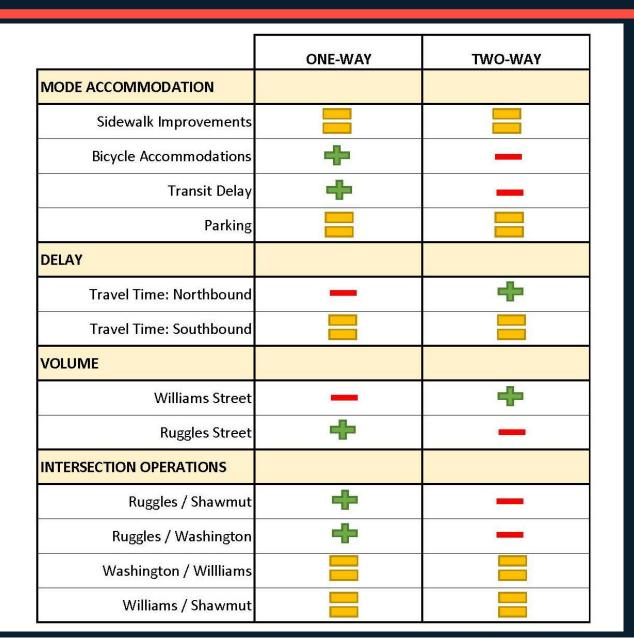


Narrow Travel Lanes and Remove 2 Parking Spaces

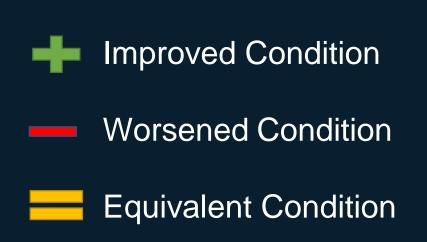
Add New Left Turn Lane

Washington at Williams

TRAFFIC FLOW / ONE WAY: EVALUATION



One-Way Traffic Flow is an overall net positive change, taking into consideration a number of factors.



WRONG WAY TRAFFIC

COMMENT: Cars from Sojourner Truth Ct. travel the wrong way on Ruggles Street.

PROBLEM: Ruggles Street is very wide and appears like a two-way street west of Dewitt.



WRONG WAY TRAFFIC



Proposed Street Design:

- The roadway will be narrower and visually read like a one-way street.
- Curb extensions will discourage wrong-way turns.

WRONG WAY TRAFFIC

Signage is faded and hard to read and should be located opposite driver.

Long Term: Signage will be improved.

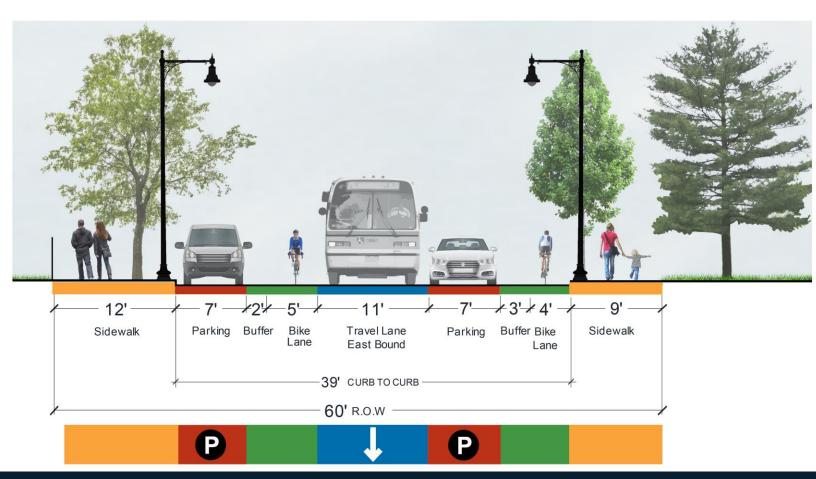
Short Term: BTD will evaluate any signage improvements that can be done now.



LANE CONFIGURATION

COMMENT:

Consider placing the bike lane outside of the parking lane. We are concerned about people getting in and out of cars next to travel lane.



Proposed Cross-Section

LANE CONFIGURATION

RESPONSE:

Parking protected bike lanes are only located where there is adequate space. Research indicates that protected bike lanes are safer for bicyclists, pedestrians and motorists.




ENFORCEMENT OF PARKING RESTRICTIONS

COMMENT:

Please enforce the parking restrictions.

RESPONSE:

Parking on Ruggles is unrestricted. Parking in resident only zones can be enforced. We will work with BTD on enforcement now and after the project is built.



TRAFFIC CALMING

COMMENT:

We reiterate support for traffic calming (i.e., raised intersections, signage) and would like to see more done if possible.



TRAFFIC CALMING

RESPONSE:

Traffic calming features have been added:

- Raised intersection at Raynor Circle/Choice Way
- All side street crossings are raised





DESIGN UPDATE: Raised Protected Bike Lanes

Protected bike lanes will be constructed at sidewalk level from Dewitt to Tremont in the contra-flow direction.



DESIGN UPDATE: Connection to Southwest Corridor


A bike connection from Ruggles Street to the Southwest Corridor Park has been added.



DESIGN UPDATE: Art Opportunities

Status of Public Art

Dewitt Playground. Arts Commission has put out their call for art in the Dewitt Playground and is going through the process of short-listing and interviewing artists to bring someone on board soon.



Ruggles / Tremont Gateway. The Arts Commission also plans on putting out the RFP for the art at the Ruggles/Tremont gateway art piece hopefully by the end of the year.

DESIGN UPDATE: Art Opportunities

- There will be an art element in the Ruggles Streetscape.
 - Give us input what you would like to see at the Art Station.





PHASE

TIMING

25% Plan Submitted.....June 2019 Final Plans.....Winter 2019 / 2020 Advertise / Bidding.....Winter 2020 Construction....Summer 2020

DISCUSSION

Visit 3 Stations

- Traffic Flow
- Street Design
- Art Opportunities



Contact: Zach Wassmouth, Boston Public Works Department Zachary.Wassmouth@boston.gov https://www.boston.gov/departments/public-works/ruggles-street-project