





PUBLIC MEETING

DESIGN PROJECT

October 29, 2019











City of Boston

• William Conroy **Project Manager**

BOSTONIA CONDITA AD. 1630. 1630.

Tetra Tech, Inc.

• Erik Maki, PE Project Manager



Boston Transportation Department



JACOBS



Landscape Architects and Planners



Tt





MEETINGS/SCHEDULE

Public Meetings to-date:

- June 30, 2016
- October 26, 2016
- February 28, 2017
- May 18, 2017
- November 15, 2017
- January 24, 2018 March 28, 2018
- October 2019

Design Effort:

Pre-design

August 2018

BOSTON LA CONDITA A.D.

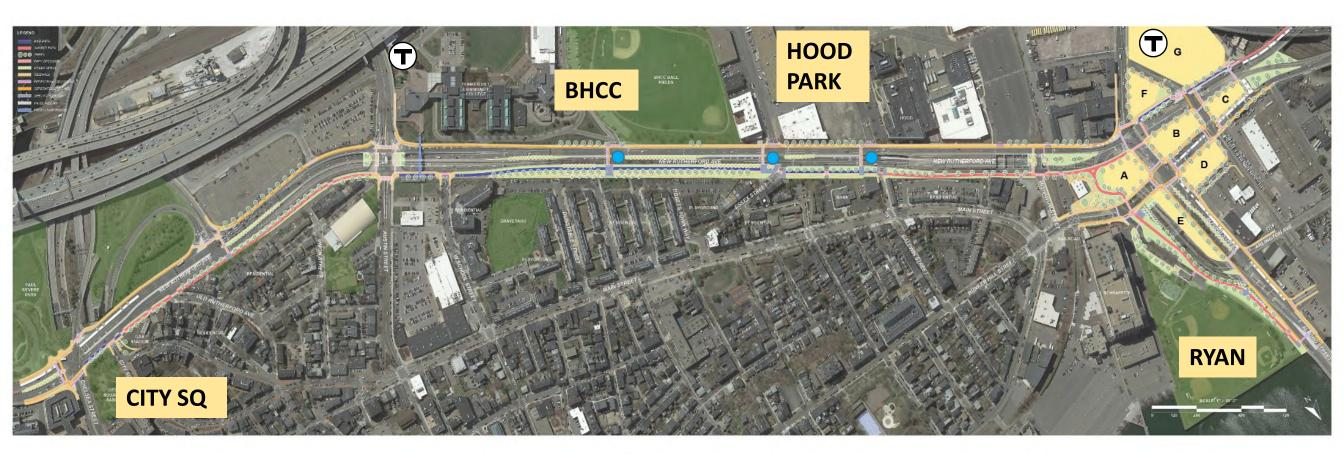
25% Preliminary Design December 2019 Feb/Mar 25% Public Hearing (TBD) 75% Design - Summer 2020 100% Design – Winter 2020 Advertise for Construction - March 2021 FY22 - FY25

Construction phase ~ \$150M



- Corridor Overview
- Road Safety Audit
- Sullivan Square
- BRT



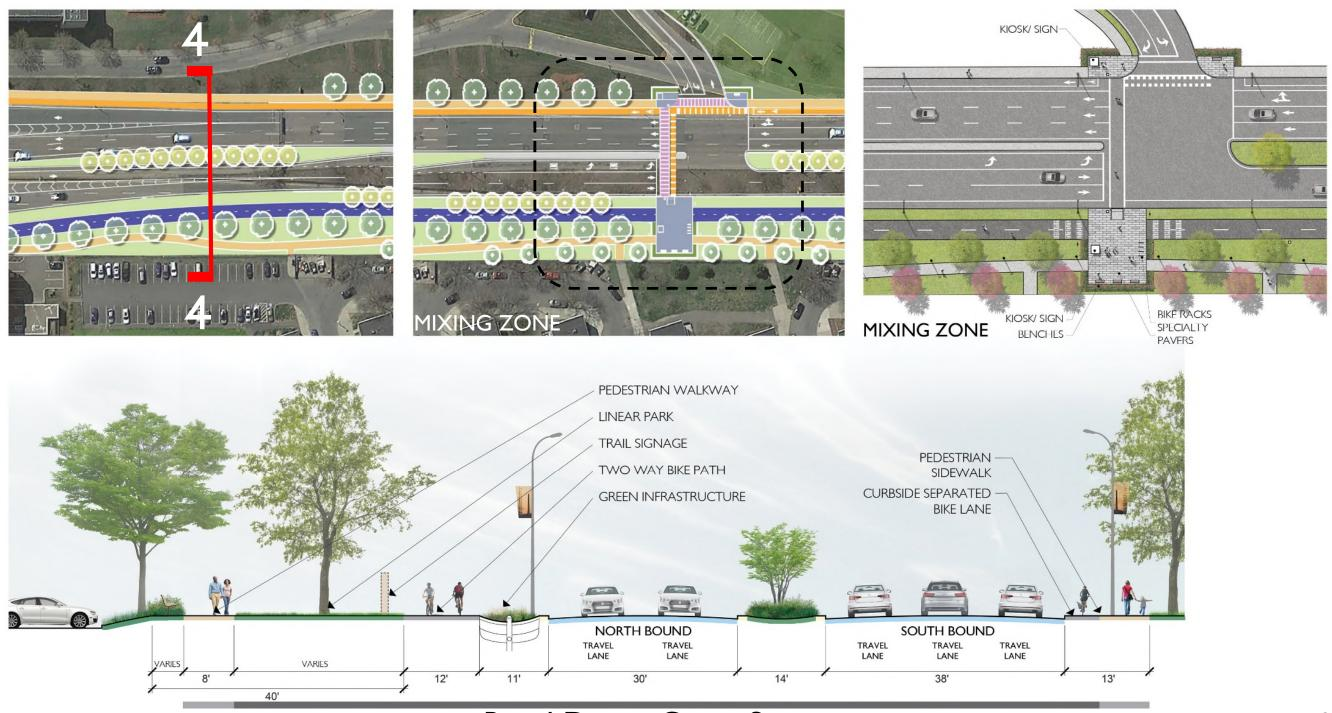


CORRIDOR OVERVIEW:

7,400 lf ~ 1.40 miles

- Road diet but maintain Regional connectivity
- Two-way bike path and walking trail
- Landscape buffer and lighting
- New pedestrian crossings to BHCC, INDS Park & the Hood Park
- SSQ new parcels A B C D
- SSQ underpass alignment -revision





Road Diet – Cross Section





RAISED CROSSINGS

- Typical Minor Street Crossings from Neighborhood
 - Baldwin Street
 - Essex Street
 - West School Street
 - Raised Crossing to prioritize pedestrians and bikes over cars
 - Interim Baldwin Crossing



• Source: Google Maps: Pond St, Brookline


BOSTON LA CONDITA A.D





ROAD SAFETY AUDIT

- August 14, 2019
- Reviewed crash data
- Field walk/tour
- Deficiencies noted
- Attendees
 - City, State
 - Advocates
 - Consultants




BOSTONIA CONDITA AD. 1630.



- Deficient or poor:
 - Sidewalks and surfaces
 - Pedestrian and bike facilities
 - ADA ramps
 - Traffic Signal equipment
 - Signs & markings
 - High speed traffic

https://gis.massdot.state.ma.us/arcgis/rest/services/Roads/R oadSafetyAudits/MapServer/0/18160/attachments/19313



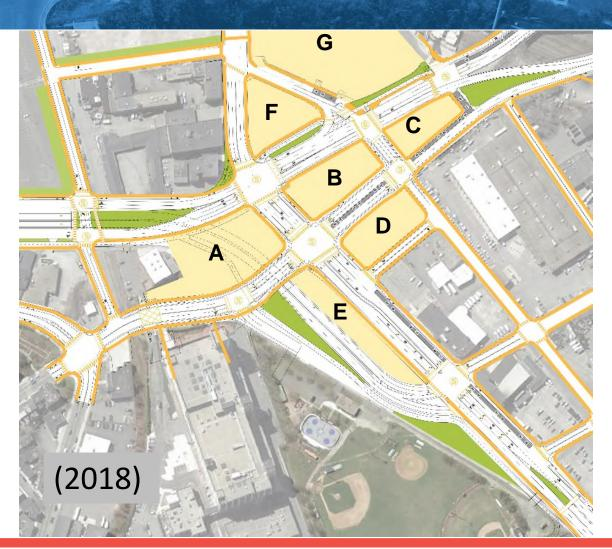






SULLIVAN SQUARE – 2018 PARCELS

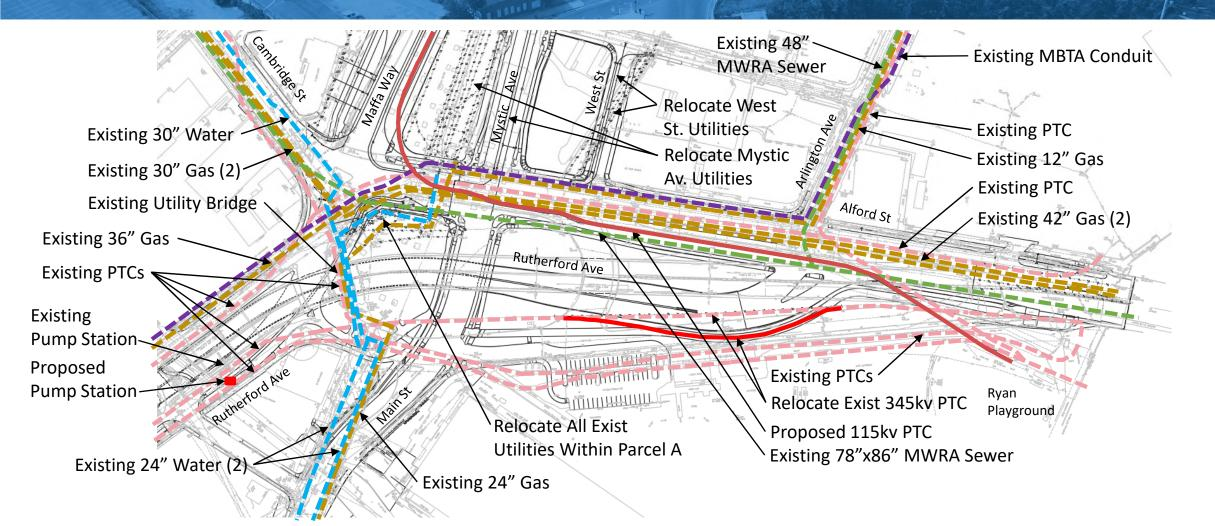
- Challenges:
 - Park flanked by Underpass
 - No roadway adjacent to park
 - Park became less accessible
 - Complex underpass staging
 - New signal delays
 - Eversource High voltage electric
 - Signal visibility with curve







SULLIVAN SQUARE UTILITIES



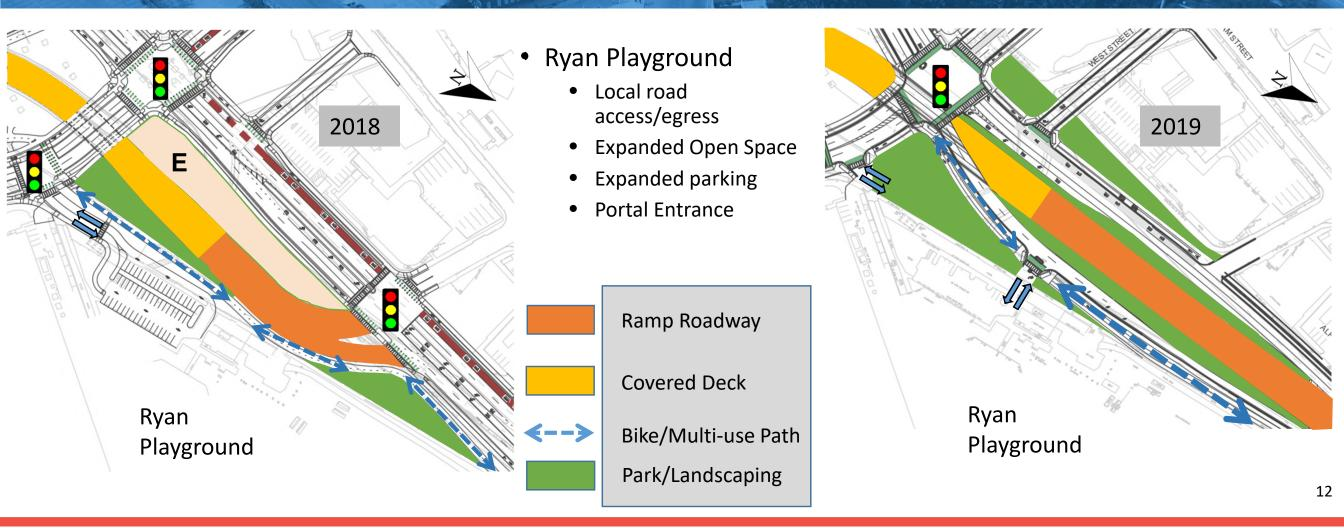
BOSTONIA CONDITA AD. 1630.





TRANSPORTATION

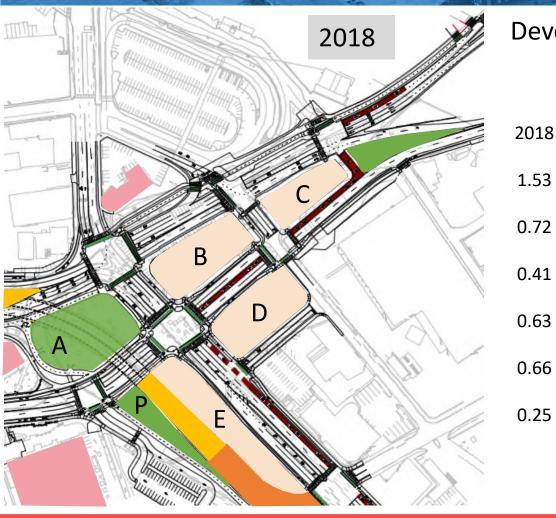
UNDERPASS – REVISED ALIGNMENT







PARCEL LAYOUT/ OPEN SPACE

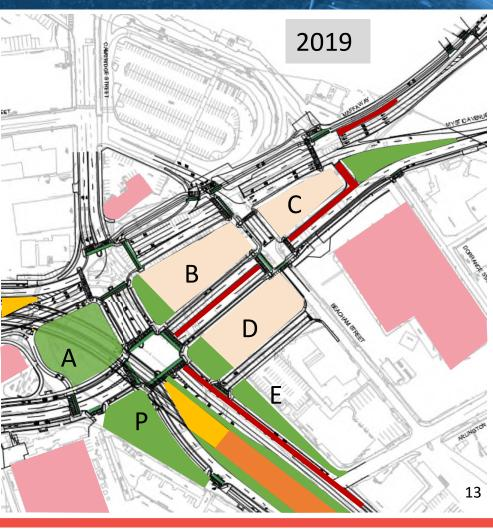


Development / Open Space (Acres) 2018 Parcel No 2019 1.53 A 1.13 0.72 B 0.83* 0.41 C 0.41

D

F

BOSTONIA CONDITA AD. 1630.



* Includes new landscape area

0.82*

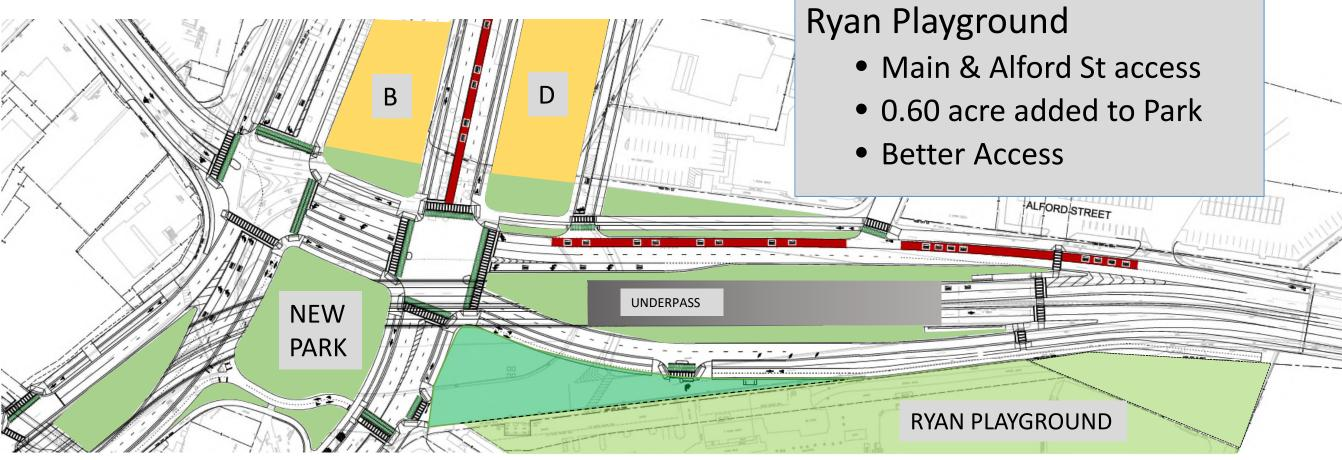
0.30*

0.59

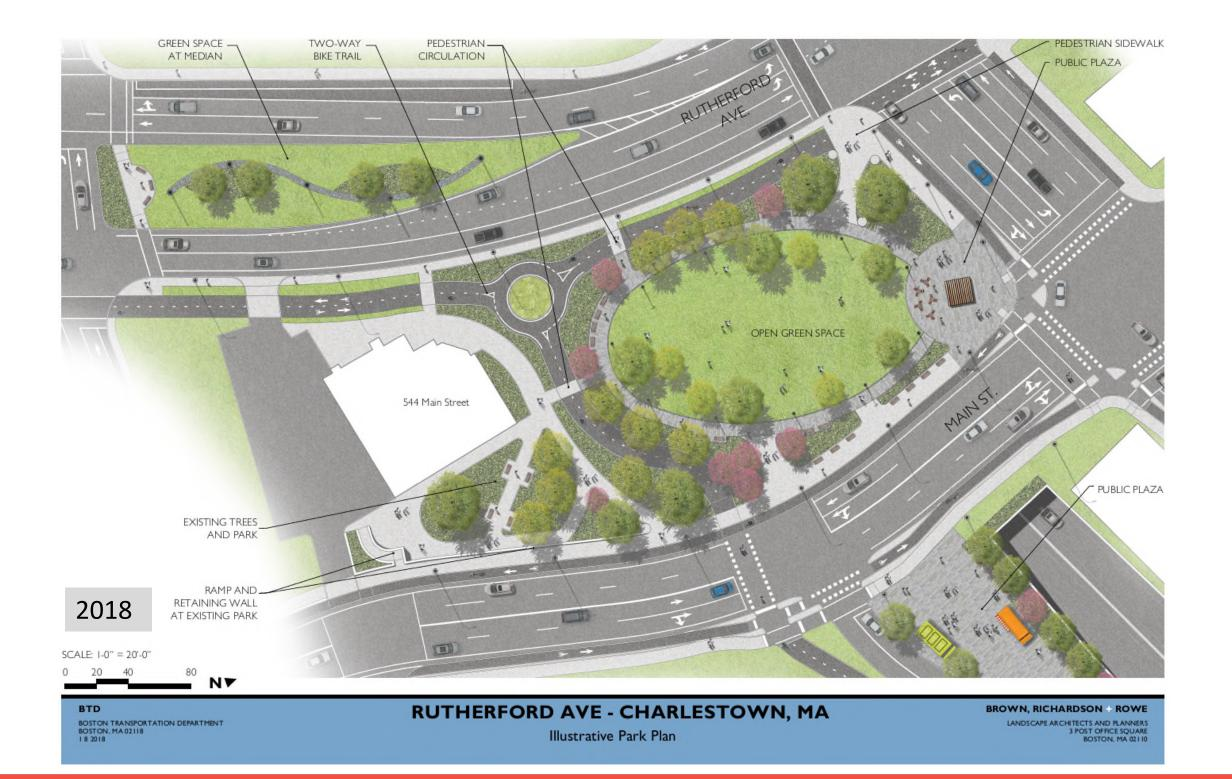




RYAN PLAYGROUND EXPANSION



BOSTONIA CONDITA A.D.





CHARLESTOWN COMMON SULLIVAN SQUARE/RUTHERFORD AVENUE CONCEPT PERSPECTIVE LOOKING WEST AT NEW CHARLESTOWN COMMON

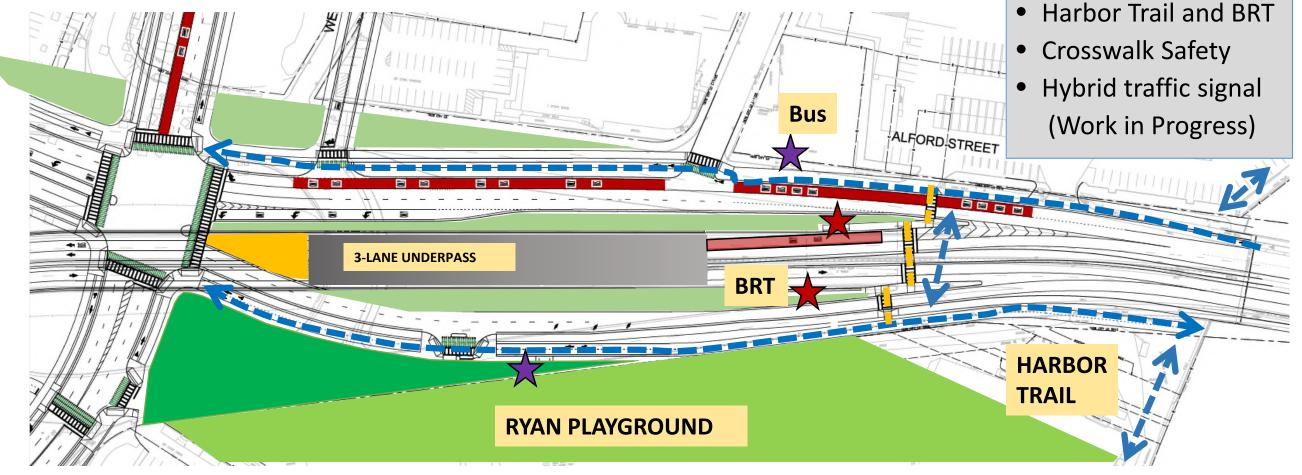


CHARLESTOWN COMMON SULLIVAN SQUARE/RUTHERFORD AVENUE CONCEPT PERSPECTIVE LOOKING EAST AT NEW CHARLESTOWN COMMON





BRT STATION & CROSSWALK FOR PED/BIKES



TRANSPORTATION








QUESTIONS?

NEXT MEETING:

TBD - February



Austin, TX Lance Armstrong path Photo credit: Adam Coppola Photography

TRANSPORTATION

⊛

FOR MORE INFO: https://www.cityofboston.gov/transportation/rutherford/